Plan



VIC 1000 SAF PLN CDN/ID 18986979

Victorian Oil Pollution Emergency Plan

Victoria – OPEP

IN THE EVENT OF AN OIL POLLUTION EMERGENCY REFER TO SECTION 4

Revision	Date	Reason for issue	Reviewer/s	Consolidator	Approver
0	21/10/2021	Issued for use	FGR, GRA	SPA	TFL
0a	27/07/2022	Re-issued to address DJPR comments		PWE	
0b	23/03/2023	Updated – Beach review	PWE	AMM	
1	11/04/2023	Submission to NOPSEMA	PWE	AMM	TFL
2	20/10/2023	Submission to NOPSEMA and DEECA	PWE	AMM	TFL

Review due	Review frequency		
Annually from date of acceptance	1 year		
·	_		

For internal use and distribution only. Subject to employee confidentiality obligations. Once printed, this is an uncontrolled document unless issued and stamped Controlled Copy or issued under a transmittal.

THE THREE WHATS

What can go wrong?

What could cause it to go wrong?

What can I do to prevent it?

Ta	able of contents	
1	Purpose 5	
2	The Proponent	5
3	Scope 5	
	3.1 Interface with other Beach Documents	6
	3.2 Beach Offshore Facilities and Activities within the Otway and Bass Basin	9
4	Quick Reference Information	13
	4.1 Hydrocarbon Types	13
	4.1.1Marine Diesel Oil	13
	4.1.2Gas Condensate	14
	4.2 Potential Worst-Case Spill Scenarios	15
	4.3 Spill Modelling Analysis	16
	4.4 Response Areas	20
	4.4.1Onshore Priority Planning Areas	31
	4.5 Immediate Actions and Notification Requirements	33
	4.5.1Vessel Spill / Collision (L1 / L2 / L3)	33
	4.5.2Loss of Integrity – Platform or Pipeline (L1 / L2 / L3)	36
	4.5.3Loss of Well Control (L2 / L3)	40
5	Response Arrangements	44
	5.1 Response Levels and Control Agencies	44
	5.1.1Level of Incident	44
	5.1.2Statutory and Control Agencies	44
	5.1.3 Joint Strategic Coordination Committee (Victoria)	46
	5.2 Beach Crisis and Emergency Management (CEM) Framework	47
	5.2.1Alignment with National ICS	48
	5.2.2Managing Director	49
	5.2.3Crisis Management Team (CMT)	49
	5.2.4Emergency Management Team (EMT)	49
	5.2.5 Source Control Incident Management Team (SCIMT)	50
	5.2.6Emergency Response Team (ERT)	50
	5.3 External Support and Arrangements	51
	5.3.1Australian Maritim Safety Authority	51
	5.3.2Australian Marine Oil Spill Centre	51
6	Crisis and Emergency Management System (CEMS)	52
	6.1 Team Meeting and Operational Planning Cycle	52
7	Responsibilities/Accountabilities	56
8	Response Strategy Selection and Implementation	57
	8.1 Net Environmental Benefit Analysis (NEBA)	61
	8.2 Strategic NEBA	63
	8.3 Source Control	66
	8.3.1Vessel	66

Based on template: AUS 1000 IMT TMP 14376462_Revision 3_Issued for Use _06/03/2019_LE-SystemsInfo-Information Mgt.

		8.3.2Pipeline / Platform	66
		8.3.3Loss of Well Control	66
	8.4	Monitoring and Evaluation	67
		8.4.1Predicting spill trajectory	68
		8.4.2Aerial / Vessel surveillance	68
		8.4.3 Satellite Tracking Buoys	68
	8.5	Protection and Deflection	68
	8.6	Shoreline Clean-Up	68
	8.7	Oiled Wildlife Response (OWR)	69
		8.7.1 Victorian State waters	69
		8.7.2Tasmanian State Waters	69
		8.7.3Commonwealth Waters	70
	8.8	Waste Management	70
		8.8.1Disposal of Waste	70
		8.8.2Waste Management Methodology	70
	8.9	Environmental Monitoring	71
9	Spil	Response Environmental Performance Outcomes, Standards & Measurement Criteria	73
10	On-	Going Response Preparedness and Exercises	79
	10.1	OPEP Review	79
	10.2	Testing Arrangement	79
11	Trai	ning and Competency	85
12	Rec	ord Keeping	88
13	List	of Abbreviations	89
14	Doc	ument Information and History	92

Table of figures	
Figure 3-1: Beach Offshore Victorian Assets	10
Figure 4-1: 300m³ Diesel Spill Otway Actionable Response Areas Summer (RPS 2022)	21
Figure 4-2: 300m³ Diesel Spill Otway Actionable Response Areas Winter (RPS 2022)	21
Figure 4-3: 603.7 m3 Vessel spill (MDO) Actionable Response Areas Otway Basin (Thylacine Field) Summer (RPS APASA, 2022)	22
Figure 4-4: 603.7 m3 Vessel spill (MDO) Actionable Response Areas Otway Basin (Thylacine Field) Winter (RPS APASA, 2022)	22
Figure 4-5: 603.7 m3 Vessel spill (MDO) Actionable Response Areas Otway Basin (Bellerive Field) Summer (RPS APASA, 2023)	23
Figure 4-6: 603.7 m3 Vessel spill (MDO) Actionable Response Areas Otway Basin (Bellerive Field) Winter (RPS APASA, 2023)	23
Figure 4-7: 603.7 m3 Vessel spill (MDO) Actionable Response Areas Otway Basin (Doris Field) Summer (RPS APASA, 2023)	24
Figure 4-8: 603.7 m3 Vessel spill (MDO) Actionable Response Areas Otway Basin (Doris Field) Winter (RPS APASA, 2023)	24
Figure 4-9: 1,337 bblm³/day Thylacine Condensate Actionable Response Areas Otway (Thylacine Field) Summer (RPS 2023)	25
Figure 4-10: 1,337 bbl 212.6 m³/day Thylacine Condensate Actionable Response Areas Otway (Thylacine Field) Winter (RPS 2023)	25
Figure 4-11: 2,584 bbl/day Condensate spill (LOWC) Actionable Response Areas Otway Basin (Artisan-1) Summer & Winter (RPS APA 2019) 26	ASA,
Figure 4-12: 7,106bbl/day Thylacine Condensate Actionable Response Areas Otway (Bellerive) Summer (RPS 2023)	26

Figure 4-13: 7,106bbl/day Thylacine Condensate Actionable Response Areas Otway (Bellerive) Winter (RPS 2023)	27
Figure 4-14: 5,055bbl/day Thylacine Condensate LOWC Actionable Response Areas Otway (Doris) Summer (RPS 2023)	27
Figure 4-15: 5,055bbl/day Thylacine Condensate LOWC Actionable Response Areas Otway (Doris) Winter (RPS 2023)	28
Figure 4-16: 300 m ³ Vessel spill (MDO) Actionable Response Areas Bass Basin (Yolla) Annual (RPS APASA, 2020)	28
Figure 4-17: 603.7 m ³ Vessel Spill (MDO) Actionable Response Areas Bass Basin (Bass 4) Summer (RPS, 2023)	29
Figure 4-18: 603.7 m3 Vessel Spill (MDO) Actionable Response Areas Bass Basin (Bass 4) Winter (RPS, 2023)	29
Figure 4-19: 1,177,496bbl Trefoil Condensate LOWC Actionable Response Areas Bass Basin (Bass 4) Summer (RPS, 2023)	30
Figure 4-20: 1,177,496bbl Trefoil Condensate LOWC Actionable Response Areas Bass Basin (Bass 4) Winter (RPS, 2023)	30
Figure 4-21: Pipeline rupture (condensate) Actionable Response Areas Bass Basin Annual (RPS APASA, 2020)	31
Figure 5-1: Joint Strategic Coordination Committee structure (Victoria). Note: Victorian Department of Transport (DoT) has been superseded by Department of Transport and Planning (DTP) on the 1st of January 2023.	46
Figure 5-2: Beach Energy Crisis and Emergency Management Framework	48
Figure 5-3: Composition example of the Crisis Management Team	49
Figure 5-4: Composition of the Emergency Management Team	50
Figure 6-1: Application of the Beach Incident Management System for Level 1 /2 / 3 spills.	52
Figure 6-2: Team Meeting and Operational Planning Cycle	53
List of tables	
Table 3-1: Summary of Beach Facilities and Activities within Victorian Waters	11
Table 4-1: Marine Diesel Physical Characteristics	14
T.H. 4.2 M. 1. Di. 10 W. D. 10	1.4

Table 4-2: Marine Diesel Boiling Point Ranges 14 Table 4-3: Condensate Otway and Bass Basin 14 Table 4-4: Summary of Otway Basin Spill Modelling 16 Table 4-5: Summary of Bass Basin Spill Modelling 18 Table 4-6: Otway and Bass Basin Priority Response Planning Areas 32 Table 4-7: Immediate Action Plan – Vessel Spill / Collisions 33 Table 4-8: Immediate Action Plan – Loss of Integrity from Platform or Pipeline 36 Table 4-9: Immediate Action Plan – LOWC 40 Table 5-1: Statutory and Control Agencies 45 Table 6-1: Team Meeting and Operational Planning Cycle Components 54 Table 8-1: Response Option Feasibility and Effectiveness by Hydrocarbon Type 58 Table 8-2: Response Feasibility and Strategic NEBA 63 Table 8-3: Waste Volume Calculation 70 Table 8-4: Waste Category, Storage, Disposal and Treatment Options 71 Table 9-1: Spill Response Environmental Performance Outcomes, Standards and Measurement Criteria 73 Table 10-1: Spill Preparedness and Response Testing Environmental Performance Outcome, Standards and Measurement Criteria 81 Table 11-1: Training Requirements for EMT Capability 86

Based on template: AUS 1000 IMT TMP 14376462_Revision 3_Issued for Use _06/03/2019_LE-SystemsInfo-Information Mqt.

List of append	dices	
Appendix A	Emergency Contacts Directory	93
A. 1. Exter	rnal Contacts	93
A. 1.	1 Regulatory Contacts	93
A. 1.	2 Responder Contacts	94
A. 1.	3 Consultant Contact	94
A. 2. Inter	nal Beach Contacts	94
A. 2.	1 Internal Beach Contacts	94
A. 3. Eme	rgency Management Team Role Checklists for Oil Pollution Event	95
Appendix B	Spill Equipment and Resources	110
B. 1. Sour	ce Control Equipment – Well Control	110
B. 1.	1 Well Control Specialists	110
B. 1.	2 MODU	110
B. 1.	3 Casing and Consumables	110
B. 2. Mair	ntenance Vessels & Vessels of Opportunity	110
B. 3. Fixed	Wing Aviation Support	111
B. 4. Helio	copter Support	111
B. 5. Oiled	d Wildlife Response	111
B. 6. Gove	ernment Resources	112
B. 6.	1 Australian Maritime Safety Authority	112
B. 6.	2 Victorian Department of Transport and Planning (DTP) Resilience and Emergency Coordination Branch	112
B. 6.	3 Tasmanian Environment Protection Authority (EPA)	112
B. 6.	4 AMOSC Resources	112
B. 7. Envir	conmental Monitoring Resources	113
Appendix C	Templates and Forms	114
C. 1. Mari	ne Pollution Report (POLREP)	114
C. 2. Mari	ne Pollution Situation Report (SITREP)	114
C. 3. Oil S	pill Incident Report – Level 1 Spill	115
C. 4. Oil S	pill Incident Report – Level 2/3 Spill	116
C. 5. Stan	d down of EMT Checklist	118
Appendix D	Bonn Agreement Oil Appearance Code	119
Appendix E	Aerial Surveillance Observer Log – Oil Spill	120
Appendix F	Aerial Surveillance Observer Log – Marine Mammals	121
Appendix G	Shoreline Assessment	122
Appendix H	Internal and External Supporting Documents and Plans	125
Appendix I	Testing Protocols Linked to Regulatory Commitments and Objectives	129

Based on template: AUS 1000 IMT TMP 14376462_Revision 3_Issued for Use _06/03/2019_LE-SystemsInfo-Information Mgt.

1 Purpose

The purpose of this Victorian Oil Pollution Emergency Plan (OPEP or 'the Plan') is to:

- Describe the arrangements regarding Beach Energy's access to resources and appropriately trained response
 personnel in order to effectively respond to and manage an emergency oil spill response in a timely manner.
- Provide timely implementation of the pre-determined response strategies as outlined in this OPEP, based on credible worst-case hydrocarbon spill risks as presented within activity-specific Environment Plan (EPs).
- Ensure the processes and response structures are consistent with those used in applicable government and industry oil spill response plans, namely:
 - National Plan for Maritime Environmental Emergencies ('NatPlan') (AMSA 2020).
 - Victorian State Emergency Management Plan (SEMP) (Emergency Management Victoria (EMV) 2021)
 - State Emergency Management Plan (SEMP) Maritime Emergencies (non-search and rescue) Sub-Plan ('Victorian Oil Spill Contingency Plan (OSCP)'), Edition 2 (Emergency Management Victoria (EMV) 2021)
 - Tasmanian Marine Oil and Chemical Spill Contingency Plan ('TasPlan') (EPA DPIPWE 2022).
 - AMOSPlan (Australian Marine Oil Spill Centre (AMOSC) 2021).
 - National Offshore Petroleum Safety and Environmental Management Authority (NOPSEMA) Guidance Note N-04750-GN1488 – Oil pollution risk management (NOPSEMA 7/7/2021).
- Ensure effective integration and use of industry and government response efforts and resources.
- Meet the following regulatory requirements:
 - Commonwealth Regulation 14(8) of the Offshore Petroleum and Greenhouse Gas Storage (Environment)
 Regulations 2009 (herein referred to as the OPGGS(E) Regulations).
 - Victoria Regulation 17 of the Offshore Petroleum and Greenhouse Gas Storage Regulations 2011 (herein referred to as the OPGGS Regulations).
 - Tasmania Regulation 20 of the Petroleum (Submerged Lands) (Management of Environment) Regulations 2012 (herein referred to as the P(SL) (MoE) Regulations).

A list of external and internal supporting references and plans applicable to the OPEP is supplied in Appendix H.

2 The Proponent

Beach Energy (Operations) Limited (Beach), is the operator of the Otway and BassGas offshore fields.

Beach are the majority owner and the nominated operator for the offshore facilities and infrastructure presented in Figure 3-1 and located within the petroleum titles relevant to the scope of this OPEP (Table 3.1)

3 Scope

This OPEP covers potential oil pollution emergencies that may result from Beach petroleum activities within State and Commonwealth waters off Victoria, including the Otway and Bass Basins. Spills within the Bass or Otway Basins may impact Victorian and/or Tasmanian jurisdictions.

The plan recognises the divisions of responsibility as defined under the terms of the "NatPlan", which have been incorporated into this plan.

Based on template: AUS 1000 IMT TMP 14376462_Revision 3_Issued for Use _06/03/2019_LE-SystemsInfo-Information Mqt.

3.1 Interface with other Beach Documents

This OPEP interfaces with the follow documents:

Beach Crisis Management Plan (CMP)

The purpose of the CMP is to detail the required actions by Beach – to be executed by the Crisis Management Team (CMT) members in line with the principle of prioritising People, Environment, Asset, Reputation, and Livelihood (PEARL). The document provides detail on the process of notification, escalation, and activation to provide a state of readiness for effective deployment and response.

The CMP addresses the response, ongoing strategic management, and associated recovery responsibilities – including processes and tools to be considered – and the strategic activities required to be initiated and associated arrangements required to be in place to manage a crisis event and to support Beach activities and personnel.

The CMP details Beach's emergency hierarchy, the key responsibilities of the Beach CMT and its links to the Beach Emergency Management Team (EMT), where providing crisis event support and focus on response hierarchy and associated strategic support.

The CMP is designed to appropriately address all Beach activities, countries and/or Business Unit locations and associated operations. Activities of primary contractors, subcontractors and suppliers are also covered under the CMP, and it is designed to be activated in the event of a Beach crisis event (or the potential thereof), primarily to support and emergency event originating from a site-based incident.

The CMP details the organisation of the CMT, and the key responsibilities held therein.

The key responsibilities of the CMT are:

- · Reaction strategically supporting emergency management efforts to contain and control a crisis event.
- Stakeholder communication managing the demand for information and interface.
- Strategic planning control, business continuity and recovery processes.

Based on template: AUS 1000 IMT TMP 14376462_Revision 3_Issued for Use _06/03/2019_LE-SystemsInfo-Information Mqt.

Beach Emergency Management Plan (EMP)

The purpose of the EMP is to provide guidance to the EMT on processes, roles, and responsibilities during an event. The document provides detail on the process of notification, escalation, and activation to provide a state of readiness for effective deployment and response.

The EMP comprises actions and guidelines to enable Beach to:

- Support any response at any site, provide operational support and advice where the event may have an impact that cannot be handled through normal business processes.
- Facilitate appropriate notifications and communication with relevant stakeholders, both internal and external.
- Coordinate sourcing and deployment of additional resources as required, including corporate assistance, communications, specialist technical input and communications.
- This is achieved through pre-planning, appropriate mitigation, and recovery management, of any potential major emergency event that may be associated with Beach's operations.

The EMP describes the operational concepts, structures, and Emergency Management (EM) arrangements for the management of response and recovery activities, by outlining the processes and interrelationships between Beach and various stakeholders. It is designed as a generic construct that can be adapted as required, recognising that each event will be unique and therefore it is not possible to be overly prescriptive.

Furthermore, the EMP is designed to provide overarching support of Beach activities at various sites, facilities, commercial locations, and associated operations. The EMP is designed to be activated in the event of a Beach emergency or crisis, to either:

- Support a serious specific site / facility emergency (drilling, exploration, or production) event that requires ongoing corporate or business continuity management and involvement.
- A Beach non-emergency related event that has the potential to significantly impact or destabilise the entire
 organisation.

The EMP details each level of its 3-tier Crisis and Emergency Management (CEM) Framework, the key responsibilities of each, the associated responsibilities of the EMT members and includes the required interface with each Beach Emergency Response Team (ERT), Plans, organisation, and responsibilities.

The Asset and Wells Emergency Response Plans are found on the intranet and provide supporting information to this Plan.

Beach Well Operations Management Plan (WOMP)

A NOPSEMA accepted the Well Operations Management Plan (WOMP) is required prior to well activities being undertaken in accordance with Part 5 of the Offshore Petroleum and Greenhouse Gas Storage (Resource Management and Administration) Regulations 2011.

The purpose of the WOMP is to detail the controls in place to restore well integrity in the event of a LOWC incident.

The WOMP specifically addresses well integrity risks and controls in accordance with the requirements of Part 5 of the OPGGS (RMA) Compilation No.8 2011. Operational safety including hazard identification, risk assessment, and controls shall be described in the MODU Safety Case and a campaign specific Safety Case Revision (SCR).

Beach Otway Offshore well-specific Source Control Contingency Plan (SCCP) inclusive of well-specific relief well plan

Well specific SCCPs detail the source control strategy to contain a LOWC event in an effective and timely manner and is submitted to NOPSEMA as part of the WOMP. These SCCPs are consistent with International Oil and Gas Producers (IOGP) Report 594 - Subsea Well Source Control Emergency Response Planning Guide for Subsea Wells (Jan 2019). The SCCPs specifically detail:

- The structure, function, and responsibilities of the Beach Emergency Management Team (EMT) and Source Control Incident Management Team (SCIMT) inclusive of external support services.
- Details of well control and emergency response procedures and processes to be applied by the EMT and SCIMT during a LOWC event.
- An analysis of alternate MODUs capable of both being mobilised to the relief well location and of performing a
 dynamic well kill operation based upon identified selection criteria (including technical capability, current location,
 Australian Safety Case status and mutual aid arrangements).
- A mobilisation and deployment plan (including logistical pathways, potential constraints, and schedule) for
 equipment and personnel for effective implementation of source control (dynamic well kill and/or well capping
 where feasible) in a timely manner.
- A well-specific worst-case discharge analysis and well kill simulation.
- Pre-identified relief well locations and relief well intersection targets.

• Casing design, mud kill weight and pumping rate required to achieve a dynamic well kill based upon the intersection target.

Activity-specific Environmental Plan (EP)

All petroleum activities in Commonwealth and State waters require an activity specific EP. Each EP includes:

- Activity specific worst-case discharge oil pollution emergency scenarios.
- Description of the environment that may be affected (EMBA) by an oil pollution emergency including key ecological
 and socio-economic receptors including matters protected under Part 3 of the EPBC Act.
- Person(s) or organisations whose interests or activities may be affected by an oil pollution emergency.
- Impact and risk evaluation for both planned operations and unplanned events inclusive of oil pollution.
- Spill response needs analysis based upon activity spill risk profile.
- Response option feasibility assessment and ALARP evaluation.

Site specific Tactical Response Plans (TRP)

Site specific Tactical Response Plans (TRPs) have been developed for priority protection areas along the Victorian coastline. The purpose of the TRPs is to pre-determine site and response information prior to an oil pollution incident to ensure an informed, timely and effective protection of priority areas as required. The TRPs detail:

Site Information: site location description and map, site access description and map, site specific logistical / access constraints, key ecological and socio-economic sensitivities within the area, nearby facilities, and services.

Response Information: response strategies and tasks, site overview and maps, response checklists, site establishment information, local information including contact details of key stakeholders, detailed task checklists, resource requirements (personnel / vehicles / vessels / equipment / site support).

Vessel-specific Shipboard Oil Pollution Emergency Plan (SOPEP) / Shipboard Marine Pollution Emergency Plan (SMPEP), or equivalent

SOPEP and SMPEP detail vessel specific spill response arrangements.

Beach Offshore Victoria Operational and Scientific Monitoring Program (OSMP).

The Offshore Victoria Operational and Scientific Monitoring Plan (OSMP) provides the framework for environmental monitoring response to Level 2 and Level 3 offshore oil spills from petroleum activities undertaken by Beach in the Otway and Bass Basins.

The OSMP is to be read in conjunction with the relevant EP, this OPEP and the activity specific Addendum to the OSMP when considering the existing environment, values and sensitivities, credible oil spill risks and potential impacts, response activities and the decision processes that will apply if a spill occurs.

The OSMP is relevant to all Beach petroleum activities within the Otway and Bass Basins regulated under the Commonwealth OPGGS(E) Regulations, Victorian OPGGSR and Tasmanian P(SL) (MoE) Regulations. This includes, but is not limited to the following activity types:

- · Operation of a facility or pipeline.
- · Vessel activities.
- Drilling and plug and abandonment.

Spill risks from the above activities that could result in a Level 2 or Level 3 spill event include two oil types:

Based on template: AUS 1000 IMT TMP 14376462_Revision 3_Issued for Use _06/03/2019_LE-SystemsInfo-Information Mqt.

CDN/ID 18986979

- · Gas condensate
- Marine diesel.

The OSMP is relevant to all oil types and states (i.e. fresh and weathered); and all distributions throughout the environment (e.g. surface, entrained, dissolved and shoreline).

3.2 Beach Offshore Facilities and Activities within the Otway and Bass Basin

This OPEP covers petroleum activities in Commonwealth waters, Victorian State waters and Tasmanian State waters within the Otway and Bass Basin.

Beach facilities and activities within the Otway Basin covered by this OPEP are summarised in Table 3-1. A detailed description of offshore facilities and petroleum activities is available within activity-specific EPs.

The locations of facilities, infrastructure and petroleum titles covered by this OPEP are presented in Figure 3-1.

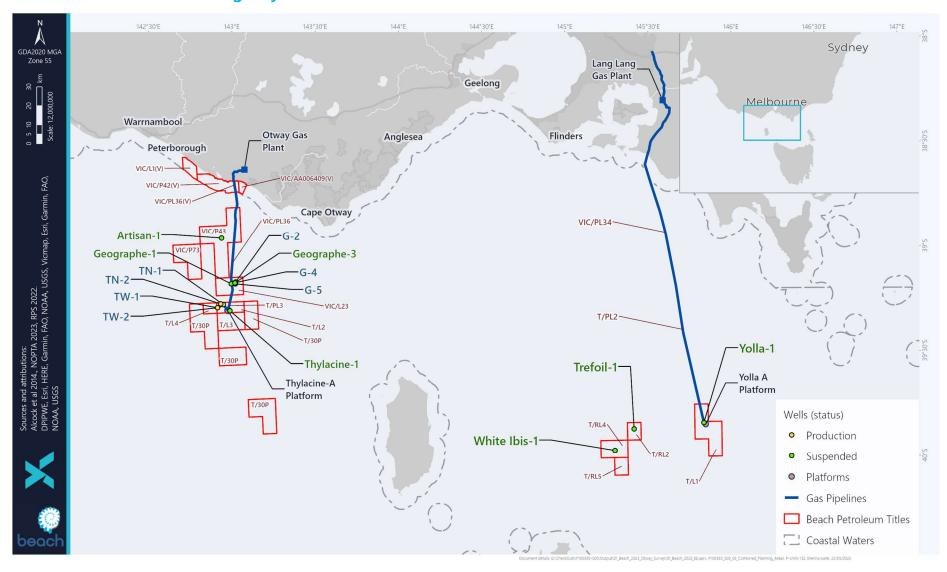


Figure 3-1: Beach Offshore Victorian Assets

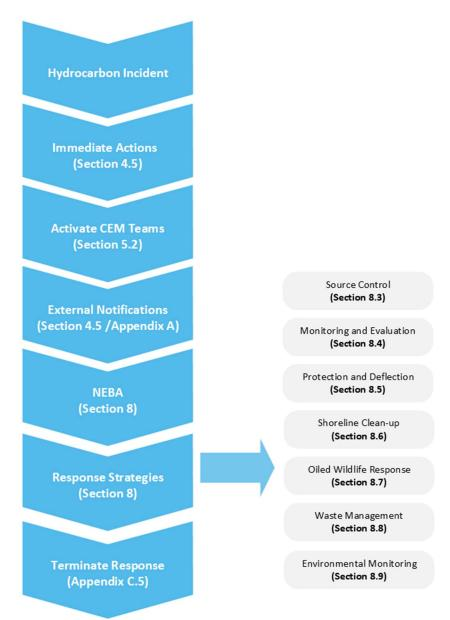
Based on template: AUS 1000 IMT TMP 14376462_Revision 3_Issued for Use _06/03/2019_LE-SystemsInfo-Information Mgt.

Table 3-1: Summary of Beach Facilities and Activities within Victorian Waters

Facility / Activity	Description	Title	Hydrocarbon type	Minimum distance from shore	Water Depth (approx.)	Flight Time (approx.)	Vessel Steaming Time (approx.)
Geographe subsea production wells	Producing Geographe gas wells; Geographe-2 (G-2), Geographe-4 (G-4), Geographe-5 (G-5)	VIC/L23	Geographe gas condensate	45 km	80 m	20 min (Warrnambool)	16 hrs (Port Anthony)
Thylacine subsea production wells	Producing Thylacine gas wells.: Thylacine North-1 (TN-1), Thylacine North-2 (TN-2), Thylacine West-1 (TW-1), Thylacine West-2 (TW-2).	T/L2	Thylacine gas condensate	70 km	100 m	25 min (Warrnambool)	20 hrs (Port Anthony)
Otway Basin Non- production wells	Suspended wells in the Otway Basin; Artisan-1, Geographe-1 and 3, Thylacine-1.	VIC/P43, VIC/L23, T/L2	Gas condensate	32 km	70 – 100 m		
Thylacine-A Platform (unmanned)	Unmanned Thylacine-A production platform, supporting the wellheads (TA-1, TA-2, TA-3, TA-4) and topsides facilities required for production metering from the combined Thylacine wells.	T/L2	Thylacine gas condensate	70 km	100 m	25 min (Warrnambool)	20 hrs (Port Anthony)
Otway Gas Pipeline	Offshore pipeline system consisting of a 500mm (20 inch) production pipeline and a 100mm mono ethylene glycol (MEG) piggyback service pipeline from the platform to the shore crossing at the Port Campbell Rifle Range, situated to the west of Port Campbell.	VIC/PL36(V) VIC/PL36 T/PL3	Co-mingled gas condensate	0-70 km	Shallow to 100 m	Varies	Varies

Facility / Activity	Description	Title	Hydrocarbon type	Minimum distance from shore	Water Depth (approx.)	Flight Time (approx.)	Vessel Steaming Time (approx.)
Bass Basin Non- production wells	Suspended wells in the Bass Basin; Trefoil- 1, White Ibis-1, and Yolla-1.	T/RL2, T/RL4, T/L1	Gas condensate	83 km	60 – 80 m		
Yolla-A Platform	Manned Yolla-A production platform, supporting the wellheads (Yolla 3, 4, 5, 6) and topsides facilities.	T/L1	Gas and condensate	93 km	80 m		
Yolla Offshore Raw Gas Pipeline	Offshore pipeline system (350 mm diameter) from the Yolla-A Platform to the shore crossing near Kilcunda.	T/L1	Gas and condensate	0 – 93 km	Shallow to 80 m		
Vessel-based activities	Site surveys, operations and project support, inspection, maintenance, and repair campaigns.	All petroleum titles in Figure 3.1	Marine diesel	0-100 km	Shallow to 100 m		
Offshore Drilling	Exploration and production drilling.	All petroleum titles in Figure 3.1	Gas condensate	0-100 km	Shallow to 100 m		

4 Quick Reference Information



4.1 Hydrocarbon Types

There are two types of hydrocarbons that are associated with the Beach's offshore activities:

Based on template: AUS 1000 IMT TMP 14376462_Revision 3_Issued for Use _06/03/2019_LE-SystemsInfo-Information Mqt.

- Marine diesel
- Gas condensate

4.1.1 Marine Diesel Oil

Marine Diesel Oil (MDO) is a light petroleum distillate. At the environmental conditions experienced in Otway and Bass Basins, marine diesel is predicted to undergo rapid evaporative loss and slicks are expected to break up rapidly. Characteristics of the MDO are detailed in Table 4-1 and Table 4-2.

Table 4-1: Marine Diesel Physical Characteristics

Parameter	MDO	
Density (kg/m³)	829 at 15°C	
API	37.6	
Dynamic viscosity (cP)	4.0 at 25°C	
Pour point (°C)	-14	
Oil category	Group II	
Oil persistence classification	Light-persistent oil	

Table 4-2: Marine Diesel Boiling Point Ranges

Parameter	Volatiles (%)	Semi-volatiles (%)	Low-volatiles (%)	Residual (%)
Boiling point (°C)	<180	180-265	265-380	>380
MDO	6.0	34.6	54.4	5
	(Non-Persistent	⇒	⇔ Persistent ⇒

4.1.2 Gas Condensate

The target reservoirs within the Otway and Bass Basin are gas condensate. As a result, no heavy oil will be present during extraction or drilling activities. The fields of the Otway and Bass Basins have slightly different condensate characteristics and potential flow rates (pressures). Characteristics of the gas condensate are detailed in Table 4-3.

Condensate characteristics indicate that spills of these fluids are likely to spread rapidly, and residual hydrocarbons potentially distributed over a large area. Any slicks will break up readily as a result of weathering processes.

Table 4-3: Condensate Otway and Bass Basin

Parameter	Geographe	Thylacine	Yolla	Trefoil
Density (kg/m³)	751 at 15°C	805 at 15°C	770.16 at 15°C	794.1 at 15°C
API	56.9	44.3	-	46.7
Dynamic viscosity (cP)	0,500 at 25°C	0.875 at 20°C	0.14 at 25°C	0.14 at 25°C
Pour point (°C)	-50	-50	-	-3
Oil category	Group I	Group I	Group I	Group II
Oil persistence classification	Non-persistent oil	Non-persistent oil	Non-persistent oil	light-persistent oil
Volatiles %	78.4	64.0	80	41.9
Semi-volatiles %	13.4	19.0	12	30.2
Low-volatiles %	7.2	16.0	6.55	16.95

4.2 Potential Worst-Case Spill Scenarios

The potential worst-case hydrocarbon spill scenarios relating to the offshore activities are:

- Uncontrolled loss of well control (LOWC) whilst drilling.
- Well release from a production well.
- Pipeline rupture.
- Release of marine diesel from vessel activities in the Otway or Bass Basin.

These hypothetical worst-case discharges have been subject to modelling via an OILMAP stochastic module used to quantify the probability of sea surface exposure, contact to shorelines, largest shoreline loading, time to shoreline loading, in-water dissolved aromatic and entrained hydrocarbon concentrations. This involved simulating multiple spill trajectories with randomly varying metocean conditions to represent varying annual conditions.

A summary of the modelling results for visual and actionable surface and shoreline exposure, minimum time to shoreline contact and maximum shoreline loading is presented in Table 4-4 for activities within the Otway Basin and Table 4-5 for activities within the Bass Basin. Further detail relating to spill modelling results and potential environmental impacts can be found within activity-specific EPs.

4.3 Spill Modelling Analysis

Table 4-4: Summary of Otway Basin Spill Modelling

Spill	Drilling 8-	LOWC	LOWC	Producing	Vessel Spill	Vessel Spill	Vessel Spill	Vessel Spill
Scenario	1/2"open hole			Wells				
Location	Artisan-1 ¹	Bellerive ⁵	Doris ⁵	Thylacine ⁴	Thylacine Field ²	Thylacine Field ³	Bellerive ⁵	Doris ⁵
Product	Thylacine condensate	Thylacine condensate	Thylacine condensate	Thylacine condensate	MDO	MDO	MDO	MDO
Release Volume	2,584 bbl/day	7,106 bbl/day	5,055 bbl/day	1,337 bbl/day	603.7 m ³	300 m ³	603.7 m ³	603.7 m ³
Duration	86 days	86 days	86 days	86 days	6 hours	6 hours	6 hours	6 hours
Sea Surface >10 g/m ² (Actionable)	Up to 4 km and 3 km under summer and winter conditions, respectively. Dissipates in <1 day.	Up to 20 km and 19 km under summer and winter conditions, respectively.	Up to 12 km and 11 km in summer and winter, respectively.	Up to 0.4 km under winter conditions only.	Up to 24.5 km and 19.6 km under summer and winter conditions respectively. Dissipates in <2 days	Up to 39.3 km and 33.1 km under summer and winter conditions respectively.	Up to 24 km and 48 km under summer and winter conditions, respectively.	Up to 17 km and 19 km in summer and winter, respectively.
Shoreline >100 g/m ² (Actionable)	Up to 4 km in summer and 8 km in winter.	Up to 16 km in summer and 44 km in winter.	Up to 25 km in summer and 24 in winter.	Nil	Up to 10 km in summer and 11 km in winter.	Nil	Up to 6 km in winter,	Up to 9 km in summer and 10 km in winter.
Shoreline >1000 g/m ² (High loading)	Nil	Up to 3 km in winter.	Nil	Nil	Nil	Nil	Nil	Nil

Spill Scenario	Drilling 8- 1/2"open hole	LOWC	LOWC	Producing Wells	Vessel Spill	Vessel Spill	Vessel Spill	Vessel Spill
Shoreline Minimum Time to Contact	3 days in summer 5 days in winter	10 days in summer 5 days in winter	5 days in summer. 4 days in winter.	N/A	7 hours in summer 4 hours in winter	7.58 days in winter	8 days in summer 4 days in winter	4 days in summer 2 days in winter
Shoreline Maximum Loading m ³	15 m ³ summer 33 m ³ winter	99 m³ in summer 193 m³ in winter	112 m ³ in summer 143 m ³ in winter	Nil	27.6 m ³ summer 24.6 m ³ winter	6.5 m ³ winter	5 m ³ in summer 29 m ³ in winter	25 m ³ in summer 35 m ³ in winter

Source 1: Beach Energy Artisan-1 Exploration Well Oil Spill Modelling. No: MAQ0795J. (2019).

Source 2: Thylacine Installation and Commissioning – Phase 5 Oil Spill Modelling Report (Rev 1). No: MAQ1160J. (19 August 2022)

Source 3: Thylacine Installation and Commissioning - Phase 5 Oil Spill Modelling - Variation 1. No: MAQ1217J. (02 November 2022)

Source 4: Otway Offshore Operations -Oil Spill Modelling (Rev 1). No: MAQ1246J (16 March 2023)

Source 5: Beach Energy Offshore Gas Victoria - Oil Spill Modelling. No: MAQ1296J (2023).

Table 4-5: Summary of Bass Basin Spill Modelling

Spill Scenario	LOWC ¹	LOWC ²	Pipeline Rupture ¹	Vessel Spill ¹	Vessel Spill ²
Location	Yolla wells	Bass 4	3 nm from shore	3 nm from shore	Bass 4
Product	Condensate	Trefoil Condensate	Condensate	MDO	MDO
Release Volume	204,250 bbl	1,177,496 bbl	3,144.9 bbl	300 m ³	603.7 m ³
Duration	86 days	86 days	57.6 minutes	6 hours	6 hours
		Sea Surfac	ce		
1 -10 g/m² (Barely Visible)	Up to 17.3 km from release site	Up to 304 km and 307 km under summer and winter conditions, respectively.	Up to 9.4 km from release site	Up to 26.6 km from release site	Up to 27 km and 42 km in summer and winter, respectively.
10 - 50 g/m² (Actionable)	Nil	Up to 57 km and 88 km under summer and winter conditions, respectively.	Up to 3 km from release site	Up to 10.7 km from release site	Up to 25 km and 21 km in summer and winter, respectively.
≥ 50 g/m² (Actionable)	Nil	Up to 16 km and 17 km under summer and winter conditions, respectively.	Up to 0.7 km from release site	Up to 2.5 km from release site	Up to 11 km and 10 km in summer and winter, respectively.
		Shoreline	•		
Maximum length of shoreline contacted >100 g/m ² (Actionable)	No contact	Up to 2 km in summer and 1 km in winter.	4 km	7 km	No contact
Maximum length of shoreline contacted >1,000 g/m ² (High loading)	No contact	No contact	No contact	4 km	No contact

Released on 20.10.23 - Revision 2 – Submission to Regulators

Document Custodian is DocCust-HSER-Environment

Beach Energy Limited: ABN 20 007 617 969

CDN/ID 18986979

Sp	oill Scenario	LOWC ¹	LOWC ²	Pipeline Rupture ¹	Vessel Spill ¹	Vessel Spill ²
	osolute minimum time before	No contact	5 days in summer	12 hours	10 hours	5 days in summer
	ntact at or above the low reshold		6 days in winter			9 days in winter
	ean maximum volume on	No contact	50 m³ in summer	6.8 m ³	24 m ³	3 m ³ in summer
sh	oreline		50 m³ in winter			6 m³ in winter

Source 1: Beach Energy – Yolla Platform Oil Spill Modelling Reprocessing Report (Rev 0). No: MAQ0925J. (25 February 2020).

Source 2: Beach Energy Bass Strait Oil Spill Modelling. No: MAQ1313J. (2023).

4.4 Response Areas

To identify areas where a response may be actionable the following oil exposures were used from NP–GUI–025: National Plan response, assessment, and termination of cleaning for oil contaminated foreshores (AMSA 2015):

- A sea surface oil exposure of 10 g/m² as this represents the practical limit for surface response options; below this thickness, oil containment, recovery, and chemical treatment (dispersant) become ineffective.
- A shoreline contact exposure of 100 g/m² as this represents the minimum thickness that does not inhibit the potential for recovery and is best remediated by natural coastal processes alone.

It is noted that within NOPSEMA Bulletin #1 Oil spill modelling (A652993) (NOPSEMA 2019) that exposures $>50 \text{ g/m}^2$ for sea surface oil is the level to inform response planning, and therefore the use of $>10 \text{ g/m}^2$ from stochastic modelling results is considered conservative. Refer to Section 4.3 for the spill modelling analysis, including the sea surface and shoreline extent for each potential spill scenario.

For the worst-case drilling LOWC, production well LOC and MDO spill scenarios identified in Section 4.2, the response areas, where a spill response could be undertaken to; protect, deflect, or mount a shoreline clean-up operation, has been identified based on the stochastic modelling outcomes for the Otway Basin (Figure 4-1 to Figure 4-15) and Bass Basin (Figure 4-16 to Figure 4-21) activities.

No shoreline contact was predicted under the annual conditions modelled for the Otway Operations Diesel Spill (300m³) (RPS 2022), Otway Operations LOC Condensate Spill (RPS 2023) and Basin LOWC scenario (RPS, APASA 2020).

Based on template: AUS 1000 IMT TMP 14376462_Revision 3_Issued for Use _06/03/2019_LE-SystemsInfo-Information Mgt.

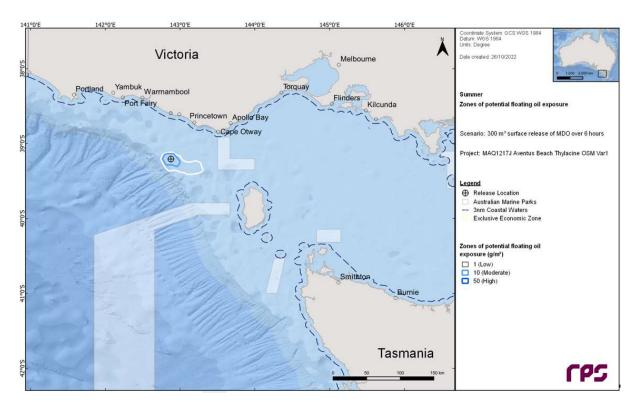


Figure 4-1: 300m³ Diesel Spill Otway Actionable Response Areas Summer (RPS 2022)

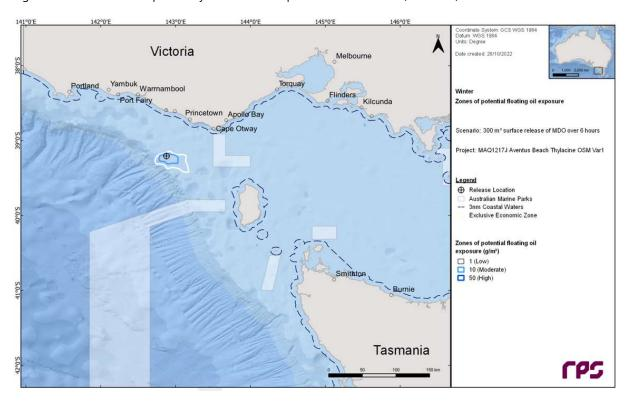


Figure 4-2: 300m³ Diesel Spill Otway Actionable Response Areas Winter (RPS 2022)

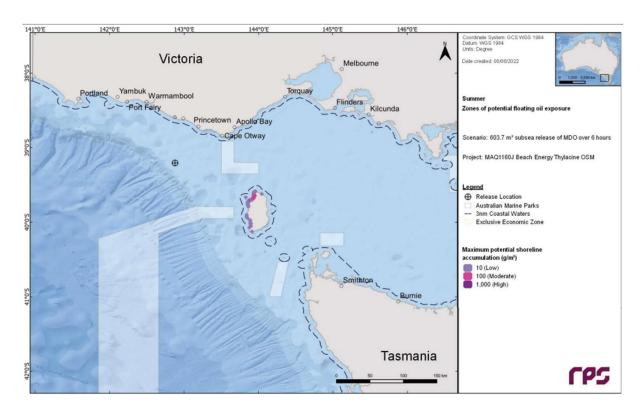


Figure 4-3: 603.7 m3 Vessel spill (MDO) Actionable Response Areas Otway Basin (Thylacine Field) Summer (RPS APASA, 2022)

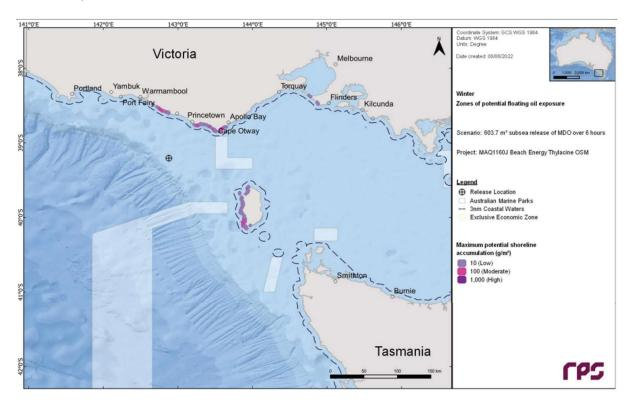


Figure 4-4: 603.7 m3 Vessel spill (MDO) Actionable Response Areas Otway Basin (Thylacine Field) Winter (RPS APASA, 2022)

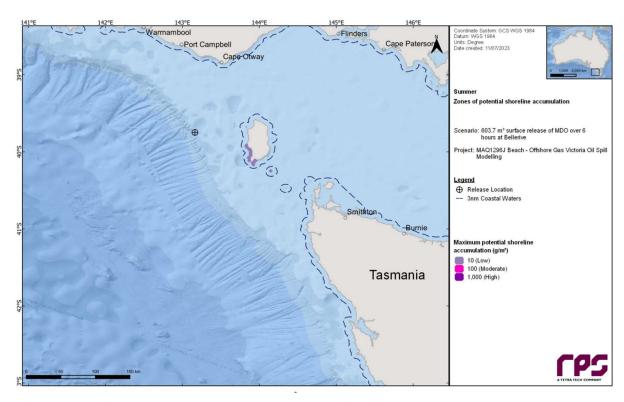


Figure 4-5: 603.7 m3 Vessel spill (MDO) Actionable Response Areas Otway Basin (Bellerive Field) Summer (RPS APASA, 2023)

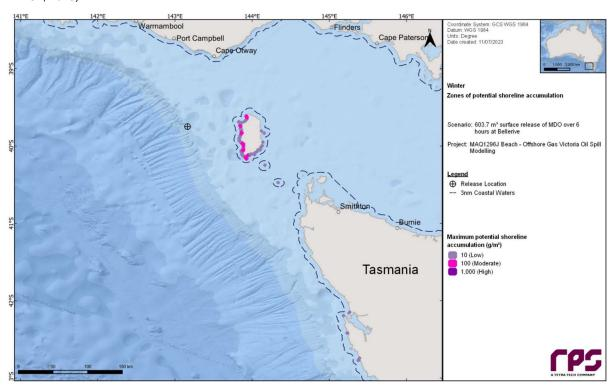


Figure 4-6: 603.7 m3 Vessel spill (MDO) Actionable Response Areas Otway Basin (Bellerive Field) Winter (RPS APASA, 2023)

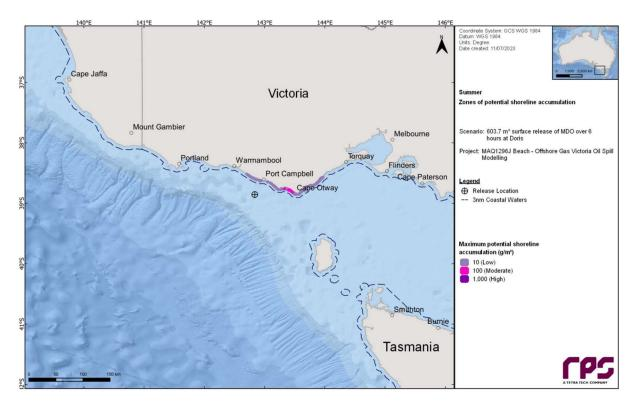


Figure 4-7: 603.7 m3 Vessel spill (MDO) Actionable Response Areas Otway Basin (Doris Field) Summer (RPS APASA, 2023)

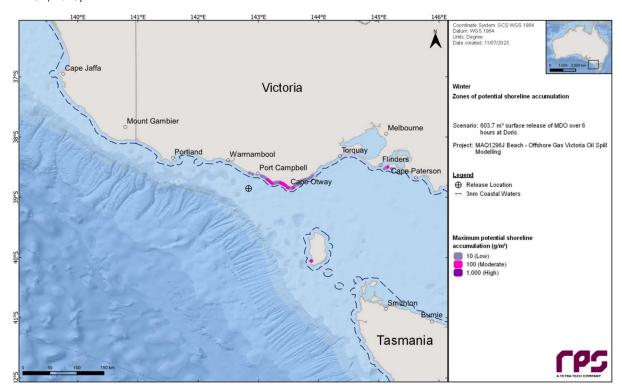


Figure 4-8: 603.7 m3 Vessel spill (MDO) Actionable Response Areas Otway Basin (Doris Field) Winter (RPS APASA, 2023)

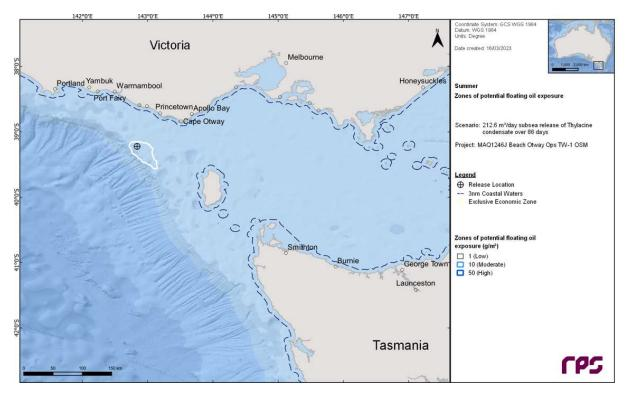


Figure 4-9: 1,337 bblm³/day Thylacine Condensate Actionable Response Areas Otway (Thylacine Field) Summer (RPS 2023)

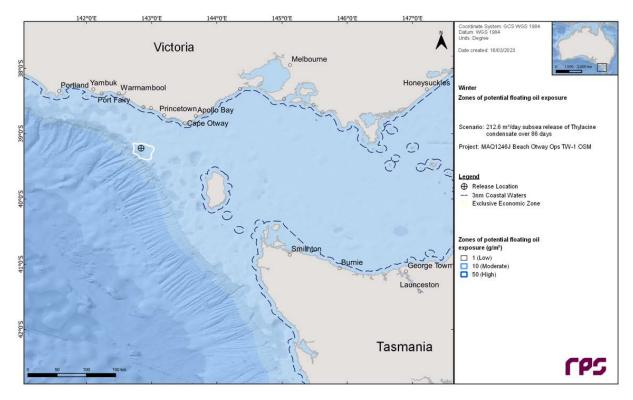


Figure 4-10: 1,337 bbl 212.6 m³/day Thylacine Condensate Actionable Response Areas Otway (Thylacine Field) Winter (RPS 2023)

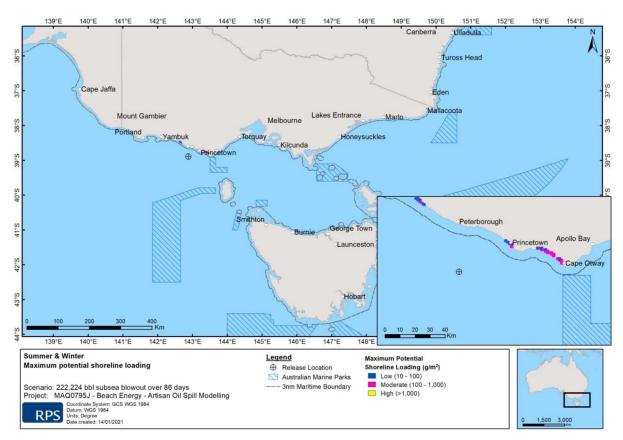


Figure 4-11: 2,584 bbl/day Condensate spill (LOWC) Actionable Response Areas Otway Basin (Artisan-1) Summer & Winter (RPS APASA, 2019)

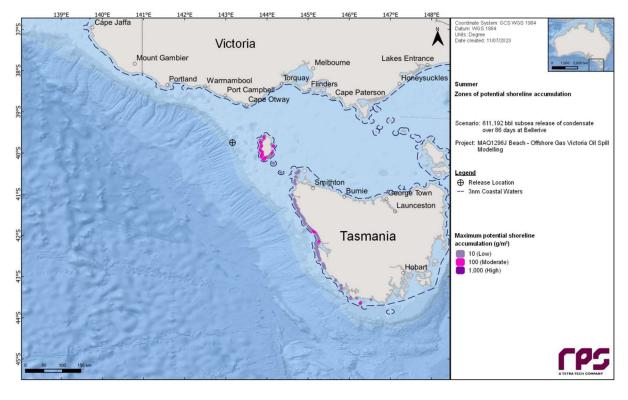


Figure 4-12: 7,106bbl/day Thylacine Condensate Actionable Response Areas Otway (Bellerive) Summer (RPS 2023)

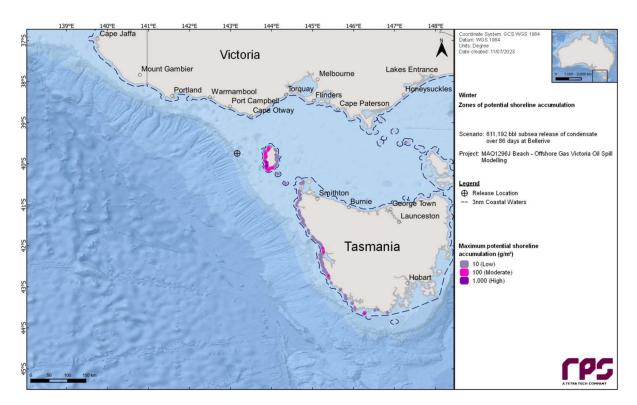


Figure 4-13: 7,106bbl/day Thylacine Condensate Actionable Response Areas Otway (Bellerive) Winter (RPS 2023)

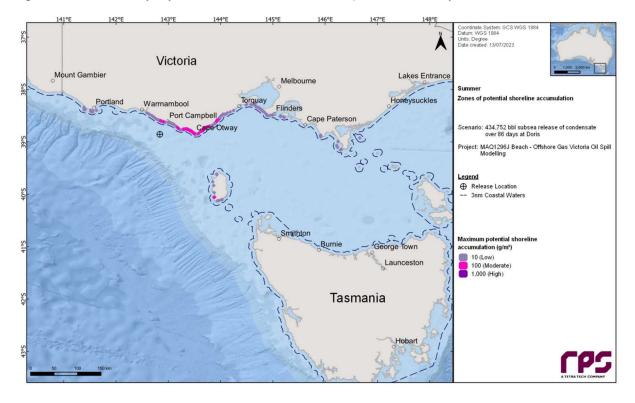


Figure 4-14: 5,055bbl/day Thylacine Condensate LOWC Actionable Response Areas Otway (Doris) Summer (RPS 2023)

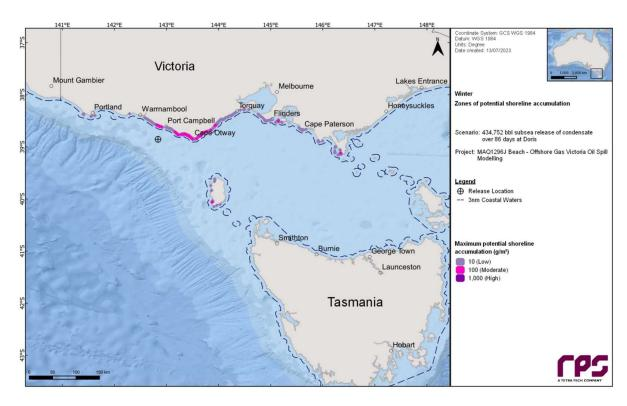


Figure 4-15: 5,055bbl/day Thylacine Condensate LOWC Actionable Response Areas Otway (Doris) Winter (RPS 2023)

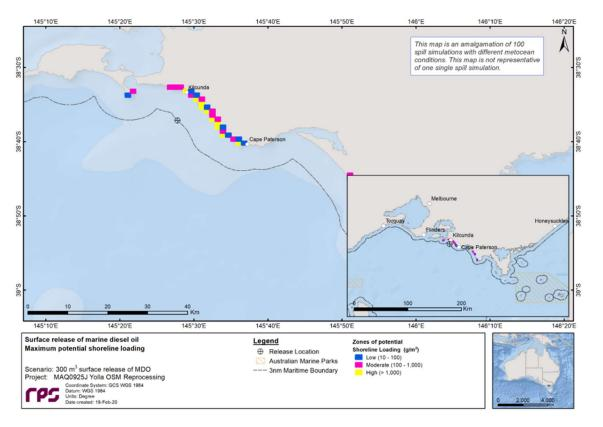


Figure 4-16: 300 m³ Vessel spill (MDO) Actionable Response Areas Bass Basin (Yolla) Annual (RPS APASA, 2020)

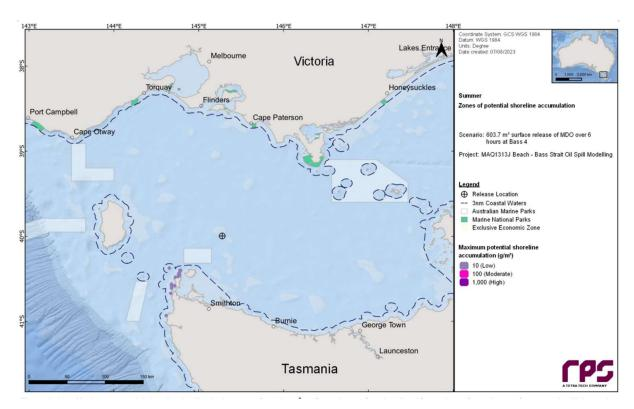


Figure 4-17: 603.7 m³ Vessel Spill (MDO) Actionable Response Areas Bass Basin (Bass 4) Summer (RPS, 2023)

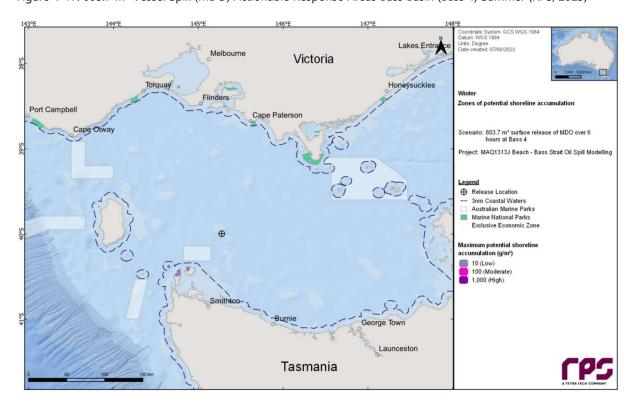


Figure 4-18: 603.7 m3 Vessel Spill (MDO) Actionable Response Areas Bass Basin (Bass 4) Winter (RPS, 2023)

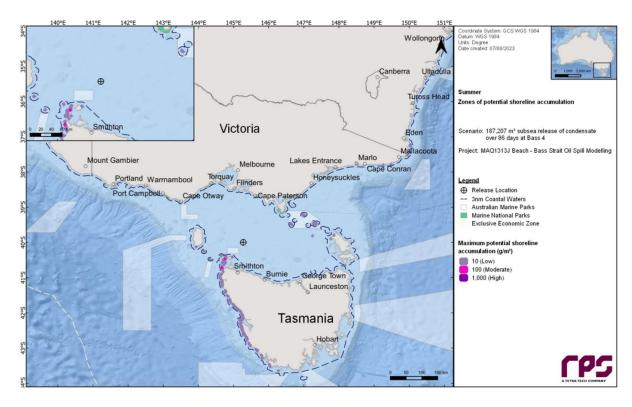


Figure 4-19: 1,177,496bbl Trefoil Condensate LOWC Actionable Response Areas Bass Basin (Bass 4) Summer (RPS, 2023)

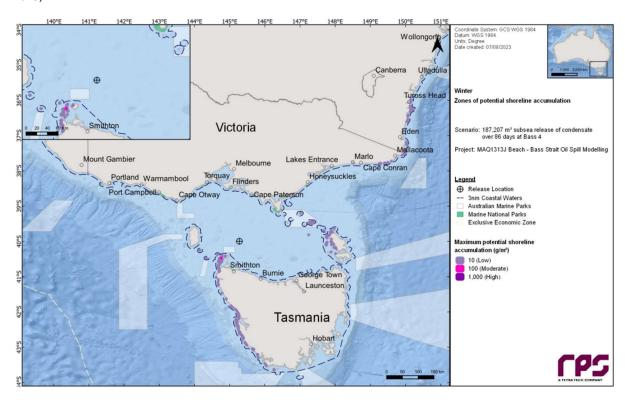


Figure 4-20: 1,177,496bbl Trefoil Condensate LOWC Actionable Response Areas Bass Basin (Bass 4) Winter (RPS, 2023)

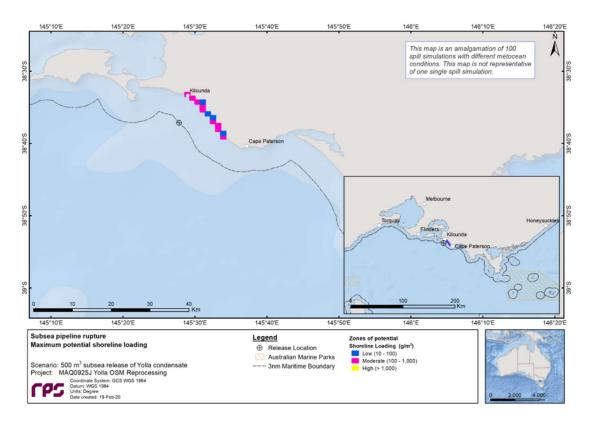


Figure 4-21: Pipeline rupture (condensate) Actionable Response Areas Bass Basin Annual (RPS APASA, 2020)

4.4.1 Onshore Priority Planning Areas

Within the onshore response areas, priority planning areas have been identified where the following two criteria are met:

- Predicted time to shoreline exposure is less than 7-days.
- Sensitive environmental receptors are present in the intertidal/coastal zone:
 - o national or international important wetlands
 - sheltered tidal flats
 - mangrove or saltmarsh habitat
 - known breeding/calving/nesting aggregation areas for protected (threatened or migratory) fauna
 - known breeding/haul-out areas for pinnipeds
 - threatened ecological communities
 - cultural heritage including First Nations

Note, the requirement for time to exposure is based upon the time required to plan and implement a response in this area, i.e. it is estimated to take approximately 5 days to develop and ground truth a tactical response plan (TRP) and 24-48 hours to mobilise equipment and personnel to location.

The priority planning areas identified for spill scenarios that are relevant to the Otway and Bass Basin assets and activities are detailed in Table 4-6. A series of TRPs have been developed for these priority protection areas to assist in implementing a rapid response.

Table 4-6: Otway and Bass Basin Priority Response Planning Areas

Priority response planning area – Otway Basin	ea Sensitive environmental receptors	
Aire River	 Wetland of national importance Saltmarsh habitat Coastal TECs (Coastal Saltmarsh, Salt-wedge Estuary Communities) 	
Curdies Inlet	 Saltmarsh habitat Coastal TECs (Coastal Saltmarsh, Salt-wedge Estuary Communities 	
Port Campbell Bay	Coastal TECs (Coastal Saltmarsh, Salt-wedge Estuary Communities)	
Princetown	 Wetland of national importance Saltmarsh habitat Coastal TECs (Coastal Saltmarsh, Salt-wedge Estuary Communities) 	
King Island	 Wetland of national importance Saltmarsh habitat Coastal TECs (Coastal Saltmarsh) Seal Rocks (off King Island) known New Zealand fur-seal breeding colony 	
Priority response planning area – Bass Basin	Sensitive environmental receptors	
Powlett River	 Victorian Desalination Plant Wetland of environmental significance Saltmarsh habitat Coastal TECs (Coastal Saltmarsh, Salt-wedge Estuary Communities) 	
Shoreline San Remo to Cape Patterson	Saltmarsh habitatCoastal TECs (Coastal Saltmarsh, Salt-wedge Estuary Communities)	

4.5 Immediate Actions and Notification Requirements

Refer to the **Emergency Contacts Directory** (Appendix A) for all internal and external contact details.

4.5.1 Vessel Spill / Collision (L1 / L2 / L3)

Table 4-7 lists the actions and notifications required for a vessel spill or collision.

Table 4-7: Immediate Action Plan – Vessel Spill / Collisions

ltem	Action	Responsibility	Timing
1.	Initial Emergency Actions		
1.1	Implement the relevant emergency response procedures to protect human life and the environment in accordance with the vessel SOPEP / SMPEP	Vessel Master	Immediate
1.2	Identify any potential fire risks and attempt to isolate the supply of oil to the spillage	Vessel Master	Immediate
1.3	Identify the extent of spillage and the weather/sea conditions in the area using initial oil spill report (Appendix C.3 or C.4)	Vessel Master	ASAP
1.4	Notify Production Manager / MODU OIM / Drill Site Manager and provide initial oil spill report (Appendix C.3 or C.4)	Vessel Master	ASAP
1.5	Notify Production Manager / Drilling Manager	PM / MODU OIM / Drill Site Manager	ASAP
1.6	Notify EMT Leader via National Response Centre (NRC)	Beach PIC	ASAP
2.	Level 1 and Level 2/3 Notifications		
2.1	All spills to sea from a vessel contact: AMSA via the Rescue Coordination Centre (RCC)	Vessel Master	Verbal: ASAP but not later than 2 hours after collision / spill. Written: POLREP to be completed ASAP.
			Written updates: as requested, or every 24 hours.
2.2	Any vessel collision with or near a facility or MODU within Commonwealth waters (>3 nm) and / or any hydrocarbon spill >80 L and / or any spill that has the	Level 1: Vessel Master / Production Manager / Drilling Manager	Verbal: ASAP but not later than 2 hours after collision / spill.
	potential to cause moderate to significant environmental damage contact: NOPSEMA	Level 2/3: EMT HSE	Written: as soon as practicable (no later than 3 days).

Item	Action	Responsibility	Timing
2.3	Any spills reportable to NOPSEMA contact: NOPTA	Level 1: Vessel Master / Production Manager / Drilling Manager Level 2/3: EMT HSE	Written: Copy of the report within 7 days of sending to NOPSEMA
2.4	Spill with potential to impact Australian Marine Park(s) or impact matters of national environmental significance (including potential for oiled wildlife) contact: Director of National Parks via Marine Compliance Duty Officer	Level 1: Vessel Master / Production Manager / Drilling Manager Level 2/3: EMT HSE	Verbal: ASAP
2.5	Potential for moderate to significant environmental damage to Victorian State waters (<3 nm) – refer to activity-specific EP for clarification contact: (Victorian) DTP – Resilience and Emergency Coordination (REC) - Operational Duty Officer	Level 1: Vessel Master / Production Manager / Drilling Manager Level 2/3: EMT HSE	Verbal: ASAP within 2 hours after becoming aware of spill. Written: ASAP, following verbal notification
2.6	Potential for impact to wildlife contact: Victorian Department of Energy, Environment and Climate Action (DEECA) State Agency Commander	Level 1: Vessel Master / Production Manager / Drilling Manager Level 2/3: EMT HSE	Verbal: Immediately, or when wildlife in Victoria is expected to be impacted
2.7	Potential for damage of national environmental significance (NES) – including protected and migratory species, Commonwealth marine reserves and RAMSAR wetlands contact: Department of Climate Change, Energy, the Environment and Water (DCCEEW)	Level 1: Vessel Master / Production Manager / Drilling Manager Level 2/3: EMT HSE	Verbal: ASAP following the discovery of NES, no later than 7 days / when directed by State Authority
2.8	Within or potential for release to cause, or may cause, environmental harm or environmental nuisance in Tasmanian State waters (<3 nm) – refer to activity-specific EP for clarification – contact: Environment Protection Authority (EPA) Tasmania For wildlife incidents within Tasmania contact:	Level 1: Vessel Master / Production Manager / Drilling Manager Level 2/3: EMT HSE	Verbal: Immediately, or when Tasmania's jurisdiction is expected to be impacted
	Department of Natural Resources and Environment Tasmania (NRET)		
2.9	Within state waters, or potential to impact state waters – notify relevant State and Port Authorities	Level 1: Vessel Master Level 2/3: EMT HSE	Verbal: Immediate, no later than 2 hours
2.10	Level 1 Spills: Complete Level 1 Incident Report (Appendix C. 3) Notify and escalate to EMT if required	Vessel Master / Production Manager / Drilling Manager Level 2/3: EMT HSE	ASAP

Item	Action	Responsibility	Timing
	Level 2/3 Spills: Complete Level 2/3 Incident Report (Appendix C. 4) Confirm Control Agency takeover of incident control: AMSA (>3 nm) or State Agency (<3 nm)		
3.	Level 2 / 3 Monitoring, Evaluation & Surveillance		
3.1	Request monitoring assistance from AMOSC via execution of Service Contract using Service Request for Mutual Aid as directed by Control Agency.	EMT Leader	ASAP
3.2	Mobilise surveillance by aircraft via service provider (Appendix D, Appendix E, Appendix F) as directed by Control Agency.	EMT Logistics	ASAP
3.3	Initiate oil spill pollution trajectory modelling as directed by Control Agency via: AMOSC DO (who will contact the service provider)	EMT Logistics	ASAP
4.	Level 2 / 3 Oil Pollution Response		
4.1	Provide support and information to the Control Agency as directed.	EMT Leader via EMLO	As directed
4.2	Determine offshore and onshore response options and request assistance from AMOSC via execution of Service Contract using Service Request for Mutual Aid and/or AMSA as directed by Control Agency:	EMT Leader	As directed
	AMSA via the Rescue Coordination Centre (RCC) Or AMOSC		
4.3	Assess and monitor shoreline and intertidal zones to identify areas affected by the Oil Pollution and to determine the nature of the impact (Appendix G) as directed by Control Agency.	EMT Leader	As directed
4.4	Validate and agree implementation of relevant Tactical Response Plan(s) with Control Agency.	EMT Leader / EMLO	ASAP
4.5	Implement Team Meeting and Operational Planning Cycle (Section 6.1).	EMT Leader	ASAP
4.6	Complete role-specific checklists as outlined in Appendix A. 3 .	All EMT	ASAP
5.	Level 2 / 3 Ongoing Monitoring		
5.1	Activate Beach Offshore Victoria OSMP as directed by State Control Agency:	EMT Leader / Monitoring Provider	Verbal: As required

Item	Action	Responsibility	Timing
	RPS		

4.5.2 Loss of Integrity – Platform or Pipeline (L1 / L2 / L3)

Table 4-8 lists the actions and notifications required for a spill from a loss of integrity from a platform or pipeline.

Table 4-8: Immediate Action Plan – Loss of Integrity from Platform or Pipeline

Item	Action	Responsibility	Timing
1.	Initial Emergency Actions		
1.1	Implement the relevant emergency response procedures to protect human life and the environment and, those procedures focused at reducing the risk of fire or explosion.	PIC	Immediate
1.2	Identify any potential fire risks and attempt to isolate the supply of oil to the spillage.	PIC	Immediate
1.3	Identify the extent of spillage and the weather/sea conditions in the area using initial oil spill report (Appendix C.3 or C.4)	PIC	ASAP
1.4	Notify Production Manager and provide initial oil spill report (Appendix C.3 or C.4)	PIC	ASAP
1.5	Notify General Manager (GM) Vic Operations and provide initial oil spill report (Appendix C.3 or C.4)	Production Manager	ASAP
1.6	Notify EMT Leader via National Response Centre (NRC)	Production Manager	ASAP
2.	Level 1 and Level 2 / 3 Notifications		
2.1	Within Commonwealth waters (>3 nm) and / or any hydrocarbon spill >80 L and / or any spill that has the potential to cause moderate to significant environmental damage contact: NOPSEMA	Level 1: Production Manager or delegate Level 2 / 3: EMT HSE	Verbal: ASAP but not later than 2 hours after collision / spill Written: as soon as practicable (no later
2.2	Any spills reportable to NOPSEMA contact: NOPTA	Level 1: Production Manager or delegate Level 2 / 3: EMT HSE	than 3 days) Written: Copy of the report within 7 days of sending to NOPSEMA
2.3	Spill with potential to impact Australian Marine Park(s) or impact matters of national environmental significance (including potential for oiled wildlife) contact: Director of National Parks via Marine Compliance Duty Officer	Level 1: Production Manager Level 2/ 3: EMT HSE	ASAP

Item	Action	Responsibility	Timing
2.4	Within or potential for moderate to significant environmental damage to Victorian State waters (<3 nm) – refer to activity-specific EP for clarification - contact: (Victorian) DTP – REC - Operational Duty Officer	Level 1: Production Manager Level 2/ 3: EMT HSE	Verbal: ASAP within 2 hours after becoming aware of spill. Written: ASAP after verbal notification
2.5	Potential for impact to wildlife contact: Victorian DEECA State Agency Commander	Level 1: Production Manager Level 2/ 3: EMT HSE	Verbal: Immediately, or when wildlife in Victoria is expected to be impacted
2.6	Potential for damage of national environmental significance (NES) – including protected and migratory species, Commonwealth marine reserves and RAMSAR wetlands - contact:	Level 1: Production Manager Level 2/ 3: EMT HSE	Verbal: ASAP following the discovery of NES, no later than 7 days / when directed by State Authority
2.7	Within or potential for release to cause, or may cause, environmental harm or environmental nuisance in Tasmanian State waters (<3 nm) – refer to activity-specific EP for clarification – contact: EPA Tasmania	Level 1: Production Manager Level 2/ 3: EMT HSE	Verbal: Immediately, or when Tasmania's jurisdiction is expected to be impacted
	For wildlife incidents within Tasmania contact: Department of NRET		
2.8	A release or potential release from pipeline within 3 nm contact:	Level 1: Production Manager	ASAP
	(Victorian) DDEECA ERR	Level 2/ 3: EMT HSE	
2.9	Notify AMSA and request 500 m exclusion zone from location of the spill. Request AMSA make a call to vessels to avoid the area:	Level 2/3: EMT HSE	ASAP
	AMSA via the Rescue Coordination Centre (RCC)		
2.10	Level 1 Spills: Complete Level 1 Incident Report (Appendix C. 3) Notify and escalate to the EMT if available response resources are inadequate Level 2 / 3 Spills: Complete Level 2/3 Incident Report (Appendix C. 4)	Level 1: Production Manager Level 2/3: EMT Leader Level 2 /3: EMT HSE	ASAP
	Notify and escalate to CMT if Level 3 response required Confirm takeover of incident by State agency (DTP) as the Control Agency (<3 nm)		

Item	Action	Responsibility	Timing
3.	Level 2 / 3 Monitoring, Evaluation & Surveillance		
3.1	Request monitoring assistance (including tracking buoy) from AMOSC via execution of Service Contract using Service Request for Mutual Aid as directed by Control Agency.	EMT Leader	ASAP
3.2	Mobilise surveillance by aircraft via service provider (Appendix D, Appendix E, Appendix F) as directed by Control Agency (inside 3nm).	EMT Logistics	ASAP
3.3	Deploy oil spill tracking buoy.	EMT Logistics	ASAP
3.4	Initiate oil spill pollution trajectory modelling as directed by Control Agency - contact: AMOSC DO (who will contact the service provider directly)	EMT HSE	ASAP
4.	Level 2 / 3 Oil Pollution Response		
4.1	Assess the feasibility and safety risks to implement source control. Develop source control strategy and implement when safe to do so.	EMT Leader	ASAP
4.2	For loss of integrity from subsea wells, inform Source Control Incident Management Team (SCIMT) – see Table 4-9 for immediate actions.	EMT Leader	ASAP
4.3	Determine offshore and onshore (if required) response options and request assistance from AMOSC via execution of Service Contract using Service Request for Mutual Aid and/or AMSA as directed by Control Agency AMSA via the Rescue Coordination Centre (RCC) Or AMOSC DO	EMT Leader	As directed
4.4	Assess and monitor shoreline and intertidal zones to	EMT Leader	As directed
	identify areas affected by the oil spill and to determine the nature of the impact (Appendix G) as directed by Control Agency.	Livii Leauei	As directed
4.5	Validate and agree implementation of relevant Tactical Response Plan(s) with Control Agency (if required).	EMT Leader / EMLO	ASAP
4.6	Implement Team Meeting and Operational Planning Cycle (Section 6.1).	EMT Leader	ASAP
4.7	Complete role-specific checklists as outlined in Appendix A. 3.	All EMT Members and specialist teams	ASAP

Based on template: AUS 1000 IMT TMP 14376462_Revision 3_Issued for Use _06/03/2019_LE-SystemsInfo-Information Mgt.

Item	Action	Responsibility	Timing
5.	Ongoing Monitoring		
5.1	Activate Beach Offshore Victoria OSMP as directed by State Control Agency – contact:	EMT Leader / Monitoring Provider	As required
	RPS		

4.5.3 Loss of Well Control (L2 / L3)

Table 4-9 lists the actions and notifications required for a LOWC incident.

Table 4-9: Immediate Action Plan – LOWC

Item	Action	Responsibility	Timing
1.	Initial Emergency Actions		
1.1	Manage the safety of personnel on rig and in operational area – activate evacuation plans. Implement Otway Offshore Well Control Bridging document for Otway drilling campaign.	MODU OIM	Immediate
1.2	Notify and escalate to Beach Drilling Superintendent / Otway Offshore Drilling Manager. Call National Response Centre (NRC) and activate: 1. Beach Source Control Incident Management Team (SCIMT) 2. Emergency Management Team (EMT) and 3. CMT	Beach Senior Wellsite Representative	Immediate
1.3	If possible / safe to do so, identify the extent of spillage and the weather/sea conditions in the area and provide initial oil spill report (Appendix C.4) to EMT Leader.	Beach Senior Wellsite Representative / Vessel Master	Within 1 hour
1.4	If possible / safe to do so, deploy oil spill tracking buoy from MODU / vessel.	Beach Senior Wellsite Representative / Vessel Master	Within 1 hour
1.5	 Prepare to control the source - activate the Offshore well-specific Source Control Contingency Plan (SCCP) inclusive of well-specific Relief Well Plan: SCIMT Leader mobilises relief well planning group. SCIMT Leader engage Well Control Specialists and prepare for mobilisation to Adelaide. Rig / Vessel Broker contacted for procuring suitable rig and support vessels. Initiate APPEA Memorandum of Understanding: Mutual Assistance to facilitate the transfer of alternate drilling unit and well site services from alternate Operator(s). 	SCIMT Leader with SC IMT	Within 2 hours
1.6	Activate Emergency Management Liaison Officer (EMLO) (if necessary).	EMT Leader	Within 1 hour
1.7	Notify Production Manager.	EMT Leader	Within 1 hour

Item	Action	Responsibility	Timing	
1.8	Notify Operations Manager.	EMT Leader	ASAP	
1.9	Implement Team Meeting and Operational Planning Cycle (Section 6.1) and establish CMT / EMT / SCIMT personnel roster providing 24-hour coverage.	EMT Leader	Within 2hours	
1.10	EMT Leader to activate and activate team.	EMT Leader	Within 2 hours	
1.11	Complete role-specific checklists as outlined in Appendix A. 3.	All EMT	As activated	
1.12	Manage the safety of all responders – activate the development of a Safety Management Plan.	EMT Leader	Within 12 hours	
1.13	BOP closure attempts with ROV initiated within 24 hrs.	SCIMT Leader	Within 24 hours	
1.14	Initiate AMOSC via execution of Service Contract using Service Request for Mutual Aid and engage AMSA to initiate National Response Team (NRT) and National Response Support Team (NRST). AMSA via the Rescue Coordination Centre (RCC) Or AMOSC DO	EMT Leader	Within 2 hours	
2.	Level 2 / 3 Notifications			
2.1	For all LOWC events contact: NOPSEMA	EMT Leader	Verbal: ASAP but not later than 2 hours after collision / spill Written: as soon as practicable (no later than 3 days)	
2.2	Any spills reportable to NOPSEMA contact: NOPTA	EMT HSE	Written: Copy of the report within 7 days of sending to NOPSEMA	
2.3	For all LOWC incidents given potential to impact Australian Marine Park(s) or impact matters of national environmental significance (including potential for oiled wildlife) – contact:	EMT HSE	Verbal: ASAP	
	Director of National Parks via			
	Marine Compliance Duty Officer (24-hr)			
2.4	For all LOWC incidents with potential for moderate to significant environmental damage to Victorian State waters (<3 nm) or the impact of wildlife (including cetaceans) contact: (Victorian) DTP – REC - Operational Duty Officer	EMT HSE	Verbal: ASAP within 2 hours after becoming aware of spill.	
	(1.515.1all) 211 1120 Operational Baty Officer		•	
2.5	Potential for impact to wildlife contact:	EMT HSE	Verbal: Immediately,	

Item	Action	Responsibility	Timing
			Victoria is expected to be impacted
2.6	Potential for damage of national environmental significance (NES) – including protected and migratory species, Commonwealth marine reserves and RAMSAR wetlands – contact: DCCEEW	EMT HSE	Verbal: ASAP following the discovery of NES, no later than 7 days / when directed by State Authority
2.7	For all LOWC incidents with potential to cause, or may cause, environmental harm or environmental nuisance in Tasmanian State waters (<3 nm) – refer to activity-specific EP for clarification – contact: EPA Tasmania For wildlife incidents within Tasmania contact: Department of NRET	EMT HSE	Verbal: Immediately, or when Tasmania's jurisdiction is expected to be impacted
2.8	Confirm takeover of incident by State agency as the Control Agency (<3 nm).	ASAP	
2.9	Notify AMSA and request 2 km exclusion zone from the well location. EMLO Request notification to marine traffic to avoid the area - contact. AMSA via the Rescue Coordination Centre (RCC)		ASAP
2.10	Complete Level 2/3 Incident Report (Appendix C. 4).	EMT Leader	ASAP
3.	Level 2 / 3 Monitoring, Evaluation & Surveillance		
3.1	Request monitoring assistance from AMOSC via execution of Service Contract using Service Request for Mutual Aid – contact: AMOSC DO	EMT Leader	Within 2 hours
3.2	Mobilise surveillance by aircraft via service provider (Appendix D , Appendix E , Appendix F).	EMT Logistics	ASAP
3.3	Initiate oil spill pollution trajectory modelling as directed by Control Agency via - contact: AMOSC DO (who will contact the service provider directly)		ASAP
3.4	Instruct project support vessels to perform support and surveillance function and engage Vessel Broker to source additional support / surveillance vessels.	EMT Logistics	ASAP
4.	Level 2 / 3 Oil Spill Response		
4.1	Provide support, information, and resources to the Control Agency as directed to the State Control Agency	EMT Leader via EMLO	As directed

Item	Action	Responsibility	Timing
4.2	Determine offshore and onshore response options and request assistance from AMOSC via execution of Service Contract using Service Request for Mutual Aid and/or AMSA as directed by Control Agency – contact:	EMT Leader	Within 2 hours / As directed
	AMSA via the Rescue Coordination Centre (RCC)		
	Or AMOSC		
4.3	Validate and agree implementation of relevant Tactical Response Plan(s) with Control Agency.	EMT HSE	ASAP
4.4	Deploy MODU and commence drilling relief well in accordance with Source Control Contingency Plan inclusive of Relief Well Plan.	SCIMT Leader / SC IMT Operations	Within 8 weeks
5.	Ongoing Monitoring		
5.1	Implement Beach Offshore Victoria OSMP as directed by State Control Agency and in consultation with Director of National Parks and DCCEEW.	EMT Leader / Monitoring Provider	As required

5 Response Arrangements

5.1 Response Levels and Control Agencies

5.1.1 Level of Incident

The National Plan classifies incidents to provide direction on the potential consequence and impact of an incident. This assists in guiding agency readiness levels, incident notifications, response actions and potential response escalations. Beach's response plan is based on those identified by the National Plan and consists of three levels, which are based on the size and/or complexity of the incident.

Level 1 Incidents are generally able to be resolved through the application of local or initial resources only (first strike capability).

Level 2 Incidents are more complex in size, duration, resource management and risk and may require deployment of jurisdiction resources beyond the initial response.

Level 3 Incidents are generally characterised by a degree of complexity that requires the Incident Controller (EMT Leader) to delegate all incident management functions to focus on strategic leadership and response coordination and may be supported by national and international resources

5.1.2 Statutory and Control Agencies

Under existing Commonwealth and State Intergovernmental Agreements, authorities have been nominated with statutory and control responsibility for incidents within harbours, State waters and Commonwealth waters around Australia.

While Beach remains accountable for spills relating to its petroleum operations, the nominated Control Agency will vary depending on source, size and location of the spill as defined in Table 5-1.

State agencies such as the Victorian Department of Transport and Planning (DTP) or the Tasmanian Environment Protection Authority (EPA) under the management of the Tasmanian Emergency Management (TEM), may assume Incident Control in state waters under the following circumstances:

- The incident is greater than a Level 1 spill in state waters and requires immediate escalation.
- The incident occurred in Commonwealth waters but has impacted on State waters.
- The Control Agency has requested State assistance.
- The State believes that Beach is not implementing an appropriate response to the incident.

5.1.2.1 Victorian State Arrangements

If an incident occurs in Commonwealth waters and impacts Victorian State waters (spreading oil slick for example), DTP will assume Incident Control over the impacted area in State Waters. The Control Agency in Commonwealth Waters will remain responsible for managing the spill outside Victorian coastal waters in consultation with the State.

Whilst DTP is the Control Agency for marine pollution in Victorian State waters, Beach shall conduct initial necessary response actions in State waters, in accordance with this OPEP and continue to manage those operations until formal incident control can be established by DTP.

Upon establishment of incident control by DTP, Beach shall continue to provide planning and resources as required by the EMT Leader Beach will make available to DTP an Emergency Management Liaison Officer (EMLO) who can mobilise to the incident control centre.

If an incident affecting wildlife occurs in Commonwealth waters close to Victorian State waters, the Control Agency may request support from Department of Energy, Environment, and Climate Action (DEECA) to assess and lead a wildlife response.

Additional detail on the management of a cross-jurisdiction marine pollution incident that originates in Commonwealth waters and results in DTP exercising its control agency obligations in State waters is provided in Section 5.1.3.

5.1.2.2 Tasmanian State Arrangements

The Tasmanian Environmental Protection Authority (EPA) is the advisory agency and management authority for prevention and mitigation, preparedness, and response for marine pollution incidents within Tasmania under the management of the Tasmanian Emergency Management (TEM).

If an incident occurs in Commonwealth waters and has an impact on Tasmanian State waters, EPA Tasmania will assume Incident Control over the impacted area in State waters while the Commonwealth Waters Control Agency will remain responsible for managing the spill outside Tasmanian coastal waters in consultation with the State. If the marine spill incident goes outside the scope, authority and/or capacity of the EPA, TEM emergency management arrangements will be applied.

When under direction of EPA, a Beach EMLO an IMO2 qualified person, shall be allocated to EPA.

The Tasmanian Oiled Wildlife Response Plan (WildPlan) is administered by Wildlife Health and Marine (WHAM) division of the Department of Natural Resources and Environment Tasmania (NRET) (formerly DPIPWE) and outlines priorities and procedures for the rescue and rehabilitation of oiled wildlife within Tasmania.

Table 5-1: Statutory and Control Agencies

Spill Location	Spill Source Statutory Agency		Contro	ol Agency	
			Level 1	Level 2/3	
	Petroleum activities	NOPSEMA	В	each	
Impact to Commonwealth	Vessel activities	AMSA	Vessel Operator	AMSA	
Waters (>3nm)	Vessel activities				
	within 500m platform exclusion zone	NOPSEMA	Vessel Operator / Ope		
	Petroleum activities (condensate)	Vic DTP / Tas EPA	Beach*		
mpact to State Waters (<3nm)	Vessel activities	Vic DTP /	Vessel Owner	Vic DTP / Tas EPA	
	(diesel) Tas EPA		/ Operator	Relevant Port Authority	

^{*}Supporting: Port of Hastings (Wilsons Promontory to Cape Schanck) and Port of Portland (Cape Otway to SA Border)

5.1.3 Joint Strategic Coordination Committee (Victoria)

The following section has been adapted from DTP (formerly DoT) guidance.

Transboundary arrangements from state to state is covered by the National Plan. Where Victorian State waters are impacted by cross-jurisdictional marine pollution incidents, DTP will only assume the role of control agency for response activities occurring in Victorian State waters, in accordance with the State Maritime Emergencies (non-search and rescue) Plan. In this instance, Beach and DTP shall work collaboratively, sharing response resources and providing qualified personnel to the DTP IMT. To facilitate effective coordination between the two control agencies and their respective IMT, a Joint Strategic Coordination Committee (JSCC) shall be established. The control and coordination arrangements for cross-jurisdictional maritime emergencies is outlined in Figure 5-1.

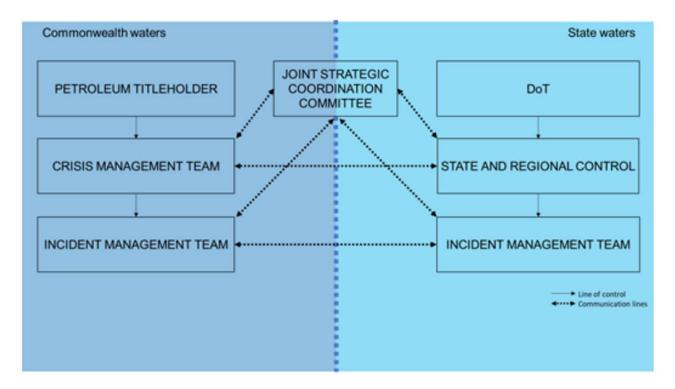


Figure 5-1: Joint Strategic Coordination Committee structure (Victoria). Note: Victorian Department of Transport (DoT) has been superseded by Department of Transport and Planning (DTP) on the 1st of January 2023.

The role of the JSCC is to ensure appropriate coordination between the respective IMTs established by multiple control agencies. The key functions of the JSCC include:

- Ensuring key objectives set by multiple IMTs in relation to the marine pollution incident are consistent and focused on achieving an effective coordinated response.
- Resolving competing priorities between multiple IMTs.
- Resolving competing requests for resources between the multiple IMTs, including those managed by Australian Maritime Safety Authority (AMSA), such as national stockpile equipment, dispersant aircraft, and the National Response Team.
- Resolution of significant strategic issues as they arise during the incident response.
- Ensuring that there is a shared understanding of the incident situation and its meaning amongst all key stakeholders.

- Ensuring there is agreement on how information is communicated to the public, particularly those issues that have actual or perceived public health implications.
- Ensuring adequate coordination and consistency is achieved in relation to access and interpretation of intelligence, information and spill modelling to promote a common operating picture.

The JSCC will be administered by DTP and the inaugural JSCC meeting will be convened by the State Controller Maritime Emergencies (SCME) once both Beach and DTP formally assume the role of control agency in respective jurisdictions.

The JSCC will be jointly chaired by the SCME and the Beach CMT/EMT Leader, who will determine whom will sit in the committee for a coordinated response. As the relevant jurisdictional authority in Commonwealth waters, NOPSEMA may opt to participate in the JSCC as they see fit.

In a cross-jurisdictional marine pollution incident, DTP and Beach shall each deploy an EMLO to corresponding IMTs for effective communication between DTP and Beach. The role of the DTP EMLO includes, but is not limited to:

- · Represent DTP and provide the primary contact for Beach, inter-agency and/or inter-State coordination.
- Facilitate effective communications between DTP's SCME and Incident Controller and the Beach CMT / EMT Leader.
- · Provide enhanced situational awareness to DTP of the incident and the potential impact on State waters.
- Facilitate the delivery of technical advice from DTP to the Beach EMT Leader as required.

The Beach EMLO will work under the direction of the DTP and will be responsible for supplying additional resources to the Control Agency as required. This would be via internal Beach resources, AMSA (NRT & NRST), and/or AMOSC service contract.

5.2 Beach Crisis and Emergency Management (CEM) Framework

The Beach emergency management structure consists of a three-tiered approach. With teams that have specific roles regarding response to and management of emergency and crisis events. This visual overview clearly depicts this framework and associated protocols for the effective management and coordination of all levels of emergency and crisis events impacting on the Beach organisation. The framework is depicted in Figure 5-2.

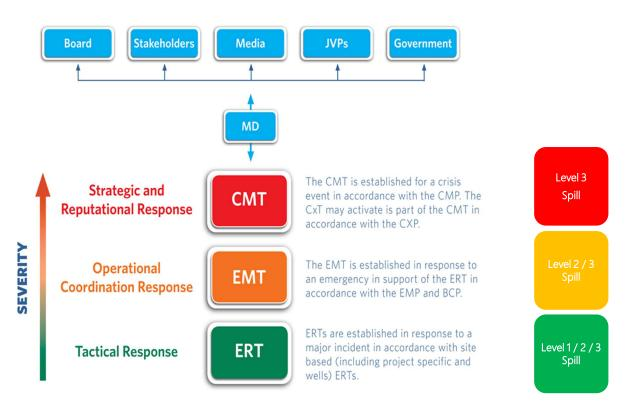


Figure 5-2: Beach Energy Crisis and Emergency Management Framework

In summary:

- Site-based ERT carry out emergency response activities at the site of the emergency.
- Adelaide and Melbourne based EMTs provide operational management support to the site-based ERT, facilitate planning and liaise with external parties for all events, Australia wide.
- Oil spill/oil pollution response capability lives within the EMT (with IMO3 trained on-call representatives to ensure expedience of access to all company-wide resources required).
- During a spill event, the IMO3 becomes the EMT Leader and the on call EMT Leader becomes the Deputy.
- Adelaide-based SCIMT interface with the MODU and implement Beach source control procedures in the event of a LOWC.
- Adelaide-based CMT undertakes crisis management operations and direct strategic actions at the corporate level, addresses implications of the crisis on the employees, is concerned with the company's reputation, relationships with external parties and joint venture partners.
- CMT is activated for a crisis event or as directed by the MD or the CMT Leader.

Based on template: AUS 1000 IMT TMP 14376462_Revision 3_Issued for Use _06/03/2019_LE-SystemsInfo-Information Mqt.

The extent of the response structure will be dictated by the size of the incident and the required response.

5.2.1 Alignment with National ICS

The structure of Beach's Crisis and Emergency Management system is aligned with the Australasian Inter-service Incident Management System (AIIMS) but modified enough to allow for established corporate processes and reporting during emergency events. The main nuance is the role change from the on-call EMT Leader to the IMO3 representative to

become the EMT Leader in the event of an off-shore oil pollution event, with the on-call EMT Leader taking the role of Deputy and remaining the information conduit into the CMT.

5.2.2 Managing Director

The Beach Managing Director (MD) will be the critical interface between the CMT and senior external stakeholders, including, but not limited to the Beach Energy Board of Directors, the media and government.

The CMT Leader will keep the MD apprised of the incident and will discuss decisions of the CMT with the MD and render advice as required. However, the MD may assume the role of CMT Leader.

5.2.3 Crisis Management Team (CMT)

Leadership of the Crisis Management Team (CMT) is empowered by the Beach MD to assume responsibility for providing strategic support in the event of a Level 3 emergency spill incident from Beach operations. A roster is maintained for the full CMT to ensure 24/7 coverage.

(Figure 5-3) provides an example of a CMT structure.

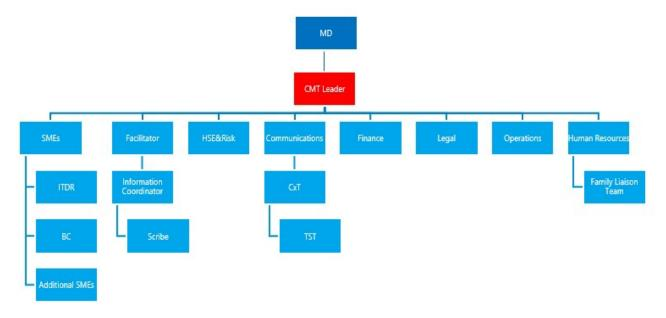


Figure 5-3: Composition example of the Crisis Management Team

5.2.4 Emergency Management Team (EMT)

The EMT for all level offshore oil spill/oil pollution event is led by the trained EMT Leader. Beach has an qualified EMT Leader on-call 24/7. In the event of an offshore oil spill/pollution event, the EMT Leader assumes responsibility for implementing this OPEP and the OSMP (under the direction of State regulators within 3nm). The implementation of the Source Control Contingency Plan (SCCP) specific to the well, remains the responsibility of Operations – Wells.

An Emergency Management Liaison Officer (EMLO) is embedded within the EMT and acts as the key interface between the EMT and the relevant State Control Agency Incident Management Teams (IMT).

The Deputy EMT Leader is the conduit of information from the EMT to the CMT (CMT Leader or CMT Operations).

The EMT Operations section will act as the liaison between the EMT and the ERT.

Based on template: AUS 1000 IMT TMP 14376462_Revision 3_Issued for Use _06/03/2019_LE-SystemsInfo-Information Mqt.

A roster is maintained for the full EMT to ensure 24/7 coverage. The NRC will activate the on-call teams, when required, as directed.

See Section 11 for details on the training and competency requirements of the EMT.

Figure 5-3 details the key roles required for an EMT.

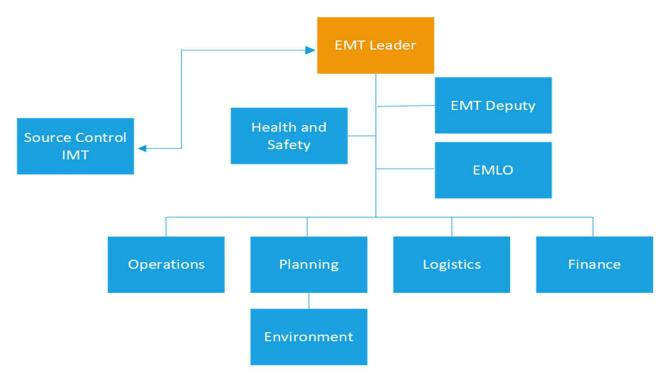


Figure 5-4: Composition of the Emergency Management Team

5.2.5 Source Control Incident Management Team (SCIMT)

In the event of an offshore well control incident, the Operations – Wells function becomes the SCIMT Leader and activates the SCIMT. If the situation requires activation of the Source Control Contingency Plan, a Source Control IMT will be established. The SCIMT Leader will lead the Source Control IMT but continues to report through to the EMT Leader. The primary function of the SCIMT is to bring the well under control, in compliance with ER priorities of PEARL.

The organisation structure and responsibilities of the SCIMT are detailed within the SCCPs and WOMPs that are produced and maintained by the asset or project owner for all wells. The structure of the SCIMT once activated for source control events is identical for all offshore incidents.

A roster is maintained for the full SCIMT to ensure 24/7 coverage.

5.2.6 Emergency Response Team (ERT)

Each site has a site, project, or area-specific Emergency Response Plan (ERP) and an ERT that is typically a Beach team led by the ERT Leader. Offshore vessels and rigs operating under contract to Beach have bridging ERPs to ensure adequacy of response and will respond to all Level 1 incidents. All plans and responses require notification to the Beach's EMT via the NRC.

The ERT is responsible for managing all site / field incidents and coordinating the incident response. The composition of the ERT will comprise of the ERT Leader, who liaises with the Operations Leader with the EMT or directly with the EMT

Leader. Various subsections will exist depending on the response strategies that have been selection. For example, typical teams of the ERT often include a source control team, aerial response team, shoreline response teams, environmental monitoring team, and the wildlife response teams. These teams will liaise with relevant subject matter experts where required. The ERT are responsible for notification to the EMT for any ERT activation, regardless of level.

All vessels and rigs are required to undertake emergency exercises prior to mobilising to Beach's permit area to ensure that communications work and that roles and responsibilities are clearly understood. These exercises are stored in Beach's incident and action reporting software (CMO) – Beach's Emergency incident and action management tracking software.

5.3 External Support and Arrangements

5.3.1 Australian Maritim Safety Authority

Upon notification of an incident involving a ship, the Australian Maritim Safety Authority (AMSA)'s National Response Team (NRT) and the National Response Support Team (NRST) will assume control of the incident and response in accordance with AMSA's Marine Pollution Response Plan. AMSA's Marine Pollution Response Plan is the operational response plan for the management of ship-source incidents. AMSA is to be notified immediately of all ship-source incidents through the AMSA Rescue Coordination Centre (RCC) Australia (see 14Appendix A for contact details).

A MoU has been established between Beach and AMSA, outlining the respective roles and responsibilities when responding to a vessel-sourced marine pollution incidents and petroleum activity related marine pollution incidents.

AMSA manages the National Plan for Maritime Environmental Emergencies (National Plan), Australia's key maritime emergency contingency and response plan. AMSA manages the trained National Response Team (NRT) and the National Response Support Team (NRST) trained to provide support to control agencies in the event of a major marine oil pollution incident. All resources under the National Plan, including the NRT and NRST, are available to Beach through request to AMSA under the arrangements of the MoU. For any oil pollution event, Beach agrees to notify AMSA immediately in the interests of facilitating the most efficient and effective response to the incident

The Guideline on Accessing National Plan Support Arrangements sets out the initial notification of AMSA regarding the mobilisation of National Plan equipment and personnel. Once the initial notification has been given to AMSA via the Control Agency, the Incident Controller or one of the Incident Management Team will liaise with AMSA to request and manage personnel from the NRT, NRST and AMOSC Core Group (see below). Requests for personnel should be made to AMSA by telephone request or email to the AMSA Environment Protection Duty Officer or another nominated AMSA person. A verbal request must be confirmed within three (3) hours by an email.

5.3.2 Australian Marine Oil Spill Centre

Beach Energy has a Master Service contract with Australian Marine Oil Spill Centre (AMOSC). Under this contract:

- AMOSC will use its best endeavours to provide training and response services generally (but not limited to) three
 AMOSC personnel or one third of AMOSC's store of equipment or consumables.
- AMOSC may request that an AMOSC Member provide equipment, consumables, or personnel in response to a request
 for services made by another AMOSC member. As such, Beach has potential access to external resources from other
 AMOSC Members, both locally and regionally. The personnel available under this mutual aid arrangement form the
 AMOSC Core Group. The minimum number of AMOSC Core Group members is 84; normally there are more than 100
 in the group. AMOSC funds the training, revalidation, and management for this number of Core Group members.

Whilst AMOSC provide a supporting role within the EMT, Beach Energy are responsible for the direction and control of all activity and matters during the Deployment Period and all activity and matters at the deployment locations in consultation and agreement with the relevant Control Agency.

6 Crisis and Emergency Management System (CEMS)

This section describes how to implement a response to an incident using the Beach Crisis and Emergency Management System (CEMS). Regardless of the size of the incident, the response process begins with incident detection, notification and activation of response personnel and other resources, and for L2 / L3 spills the establishment of the incident command, in the form of the EMT and Leader. The IMO3 EMT Leader is the 'Incident Commander' and as the response develops, the CEMS organisational structure and cyclical planning process are established.

For larger, more complex incidents (L2 / L3 spills), the EMT will expand in staffing (resourcing sought from within Beach or external SMEs) and the planning cycle becomes increasingly critical. All oil pollution response activities will include a written Incident Action Plan (IAP) which includes tactics and resource assignments to accomplish the response objectives established by the EMT Leader. The response is typically divided into operational periods, and the IAP is reviewed and revised during each operational period to reflect current objectives, strategies, and response tactics to meet evolving incident conditions.



Figure 6-1: Application of the Beach Incident Management System for Level 1 /2 / 3 spills.

6.1 Team Meeting and Operational Planning Cycle

Emergency Management (EM) is a 'team' orientated process: the EMT Leader, through the Deputy, will have reporting requirements to the CMT Leader and will need to receive updates from the site based ERT and/or the SCIMT Leader.

Once the team is activated and following an initial assessment of the specific circumstances of the oil spill/pollution emergency, the EMT Leader will lead and guide the EMT through a defined response process for emergency oil spill/oil pollution scenarios and responses, as outlined in Figure 6-2 and Table 6-1.

In order for this to occur with all participants receiving and giving information at the same briefing, the 'Team Process' has been adopted by Beach EMTs and the CMT. The team meeting and operational planning cycle is to be implemented until each of the strategy-specific termination criteria have been met. The structure of the EMT and frequency of the operational periods is relative to the scale and stage of the spill event.

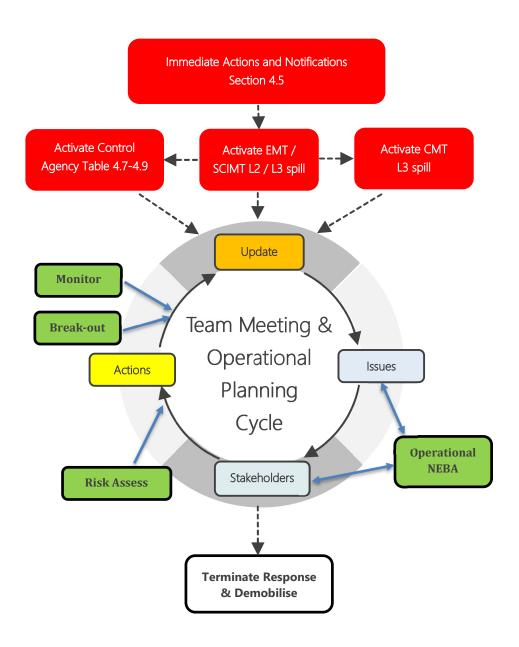


Figure 6-2: Team Meeting and Operational Planning Cycle

Table 6-1: Team Meeting and Operational Planning Cycle Components

Immediate Actions and Notifications

First Responders:

Implement Immediate Action Plan and make notifications relevant to spill scenario as per Section 4.5 for either:

- Vessel spill / collision (L1 / L2 / L3).
- Loss of integrity platform or pipeline (L1 / L2 / L3).
- LOWC (L2 / L3).

Provide EMT Leader with initial oil spill report (Appendix C.3 and C.4).

Activate

- EMT Leader: Assess event against the initial site situation report from First Responders and Activate EMT Planning and team for any L2 or L3 spill.
- EMT Leader: assessing event, clarify roles and tasks required, including communication protocols with CMT.
- Notify SCIMT Leader for any LOWC event (if notification did not come from SCIMT).
- Notify the CMT Leader upon activation and immediately for any L3 spill.
- Notify the State Control Agency for any spill impacting or potentially impacting State waters.
- Determine team composition and commence callout (through the NRC) (see 14Appendix A).
- Establish the Crisis Comms Network and reporting frequency with the ERT and CMT.
- EMT Members and SCIMT Members: Attend EM Room and access Role Boxes.
- Conduct initial assessment.
- Commence objective setting with Planning and Control Agency (when relevant).
- Clarify issues and/or concerns.
- Develop initial plan of action based upon feasible response strategies (Section 8).
- Prepare for team briefing.

Update

- Conduct team briefing Establish 'rules' and chain of command (see ERP).
- Gather current event information, utilising initial report (Appendix C.3 and C.4) / team's knowledge / damage assessments.
- Assess current event status and severity / potential severity informed by operational monitoring.
- Establish response priorities.
- Identify response areas and onshore priority planning areas (Section 4.4).
- List and agree outcomes and strategic objectives.
- Assign roles and responsibilities.
- Resolve issue / concerns.
- Review team objectives display prominently in the EM Room.
- Establish operational periods based upon spill risk profile (6/12/24/48 hours).

Issues

- For each outcome and objective, identify and list response issues and potential limiters.
- Commence scenario planning based on feasible response strategies (Section 9).
- Draft Operational NEBA (Section 8.1) in collaboration and to the agreement of relevant Control Agency.
- Confirm protection priorities and key protection outcomes in collaboration and to the agreement of relevant Control Agency.
- Team members should consider issues specific to their role.

Stakeholders

- Identify stakeholders internal and external based upon assessment of potential hydrocarbon exposure. Use issues list as a prompt.
- Consider prioritising stakeholder list.
- EMLO to undertake stakeholder liaison.
- Engage relevant stakeholders and validate draft Operational NEBA (where relevant to stakeholders).
- Record stakeholder interactions and consider stakeholder objections or claims.
- Form and approve key messaging ASAP.

Actions

- Undertake risk assessment considering, asset integrity / safety / health / quality / environment (considering outcomes of operational NEBA and relevant Stakeholder objections or claims).
- Develop and agree strategy specific IAPs with Control Agency (inclusive of Tactical Response Plans) and establish monitoring, evaluation, and surveillance program.
- Identify and allocate tasks including who is responsible and when they are due.

- EMT members clearly briefed on strategy specific IAPs, roles and responsibilities defined, and tasks allocated.
- Record and track progress and completion in EMQNet.

Break-out

- All team members as needed, can break out to execute actions in accordance with strategy specific IAPs.
- Deputy to brief CMT (Leader or Operations, as decided).
- All teams to monitor and record response effectiveness.
- All members are to return at the agreed operational period interval, ready to update on actions executed.

Terminate Response & Demobilise

- Strategy-specific termination criteria must be achieved prior to terminating response:
- **Source Control:** controls successfully implemented to stop the source of the spill and no further risk from release from vessel, facility or infrastructure.
- Monitoring & Evaluation: source control successfully implemented and released hydrocarbon no longer posing risk to receptors at actionable thresholds as agreed with State Control Agency.
- Protection and Deflection: Monitoring evaluation and surveillance indicates shoreline(s) no longer at
 risk from actionable thresholds of hydrocarbon and no net benefit gained by continuing protection
 and deflection as agreed with State Control Agency.
- Shoreline Clean-up: Shorelines affected by actionable thresholds of stranded oil cleaned until no net benefit gained by continuing clean-up operations as agreed with State Control Agency. N.B. shoreline monitoring continues following termination of clean-up operations as agreed with State Control Agency.
- **Oiled Wildlife**: No affected wildlife detected and affected individuals that have been (where possible) captured, triaged, and rehabilitated as agreed with State Control Agency and / or Commonwealth Department of the Environment and Energy.

Based on template: AUS 1000 IMT TMP 14376462_Revision 3_Issued for Use _06/03/2019_LE-SystemsInfo-Information Mqt.

7 Responsibilities/Accountabilities

For Level 1 spills, the site ERT Leader has responsibility for oil spill/oil pollution response and implementation of this OPEP.

For Level 2/3 spills, the Beach EMT Leader has responsibility for oil spill/oil pollution response and implementation of this OPEP in parallel with the Emergency Management Plan (EMP) (INT 1000 SAF PLN, CDN/ID 18025990).

For any LOWC event, the SCIMT Leader has the responsibility for the implementation of the well-specific Source Control Contingency Plan (SCCP) inclusive of relief well planning. Roles and responsibilities for the SCIMT members (Section 5.5) are detailed within the well-specific SCCP.

Individual role checklists for the EMT can be found Appendix A.3.

Role-specific responsibilities for an offshore oil pollution emergency are detailed in the immediate actions and notifications (Section 4.5) of this OPEP.

For Level 3 spills, the CMT has responsibility for implementation of the CMP. CMT individual role checklists can be found in Appendix B of the CMP.

8 Response Strategy Selection and Implementation

There are several response strategies which can be utilised in response to hydrocarbon spills, including:

- Source control
- Monitoring and evaluation
- Assisted natural dispersion
- Chemical dispersants
- Containment and recovery
- Protection and deflection
- Shoreline assessment and clean-up
- Oiled wildlife response.

Table 8-1 summarises the response options that are feasible and effective in response to the hydrocarbon types associated with the Otway and Bass Basin offshore activities.

Table 8-1: Response Option Feasibility and Effectiveness by Hydrocarbon Type

Response Strategy	Hydrocarbon Type	Feasibility / Effectiveness	Implement	Justification
Source control	Gas Condensate & MDO	Feasible & effective	Yes	Always primary spill response strategy. Reduction in release volume has direct environmental benefit.
				N.B. Relief well is the primary strategy for responding to a LOWC event. Well capping is not technically feasible.
Monitor & evaluate	Gas Condensate & MDO	Feasible & effective	Yes	Both gas condensate and MDO will largely evaporate and disperse rapidly, a residual fraction of the hydrocarbon may spread to sensitive receptors. Monitoring and evaluation of the spill trajectory will provide information to inform other response strategies and monitoring requirements.
Assisted natural dispersion	Gas Condensate	Not feasible & not effective	No	Gas condensate will evaporate and disperse rapidly, therefore assisted natural dispersion will present no net environment benefit.
	MDO	Feasible but partially effective	Pending Operational NEBA	MDO will evaporate and disperse rapidly. Depending on weather conditions, thickness of surface slick proximity to sensitive receptors this response may present a net environmental benefit.
Chemical dispersants	Gas Condensate & MDO	Feasible but not effective	No	Not recommended for Group I oils such as condensate due to the very low viscosity and high volatility – generally no environmental benefit gained by the application of dispersant on Group I oils.
				Subsea dispersant injection (SSDI) may reduce volatile organic compounds (VOCs) at sea surface within the response area, therefore creating a safer work environment for responders. However, given capping stack system (CSS) are not feasible to deploy, SSDI is not considered for this application. If the SCIMT determine that is a benefit to safe offshore operations, then it may be considered with a separate risk assessment. Confirmation for emergency use must be obtained from NOPSEMA – see External Contacts Directory (Appendix A)
	MDO	Feasible but not effective	No	Although "conditional" for Group II oil, the size of potential spill volume and the natural tendency of spreading into very thin films is evidence that dispersant application will be

Response Strategy	Hydrocarbon Type	Feasibility / Effectiveness	Implement	Justification
				an ineffective response. The dispersant droplets will penetrate through the thin oil layer and cause 'herding' of the oil which creates areas of clear water and should not be mistaken for successful dispersion (see ITOPF – Technical Information Paper No. 4: the use of chemical dispersants to treat oil spill/oil pollution).
Containment & recovery	Gas Condensate	Not feasible & not effective	No	High volatility of condensate creates inherent safety risks when attempting to recover mechanically.
				Logistically, gas condensate will evaporate faster than the collection rate of a thin surface film present. To be of value, contain and recover techniques are dependent on adequate oil thickness (generally in excess of $10~g/m^2$)
	MDO	Not feasible & not effective	No	Low viscosity property allows for efficient containment by boom and recovery by oleophilic skimmers (i.e. komara disc skimmer) with ~90% hydrocarbon to water recovery rate.
				To be of value, contain and recover techniques are dependent on adequate oil thickness (generally in excess of $10~g/m^2$).
				The normal sea state of the Otway and Bass Basins does not provide significant opportunities to utilise this equipment.
Protection & deflection	Gas Condensate	Potentially feasible & partially effective	Pending Operational	High volatility of condensate creates inherent safety risks when attempting to deflect mechanically.
			NEBA	The normal sea state of the Otway and Bass Basins does not provide significant opportunities to utilise this equipment efficiently.
	MDO	Potentially feasible & partially effective	Pending Operational	Low viscosity property allows for efficient protection and deflection with boom such as absorbent, zoom boom and beach guardian.
			NEBA	The normal sea state of the Otway and Bass Basins does not provide significant opportunities to utilise this equipment efficiently.

Response Strategy	Hydrocarbon Type	Feasibility / Effectiveness	Implement	Justification
Shoreline assessment & clean-up	Gas Condensate	Potentially feasible & partially effective	Pending Operational NEBA	Condensate is highly volatile and will evaporate naturally even if shoreline impact occurred. Potentially, more environmental impact would occur during clean-up operations depending on the shoreline type and sensitivities present. Shoreline assessment activities would occur if shoreline impact occurred.
	MDO	Potentially feasible & partially effective	Pending Operational NEBA	The normal sea state of the Otway and Bass Basins encourages natural processes with high energy wave action, wind and regular storm events. Potentially, more environmental impact would occur during clean-up operations depending on the shoreline type and sensitivities present. Shoreline assessment activities would occur if shoreline impact occurred.
Oiled wildlife response	Gas Condensate	Potentially feasible & partially effective	Yes	If oiling occurs in areas above the conservative environmental exposure threshold of $>10 \text{ g/m}^2$ for surface & $>100 \text{ g/m}^2$ for shoreline, oiled wildlife response may be effective.
	MDO	Potentially feasible & partially effective	Yes	At the direction of State Control Agency, impacts to wildlife shall be monitored and oiled wildlife response implemented to affected wildlife as appropriate. Effectiveness of response option depends on affected species and habitat type.

8.1 Net Environmental Benefit Analysis (NEBA)

The NEBA process is used to compare the likely positive and negative outcomes of various oil spill response options with respect to environmental sensitivities at risk from the spill or response activities. NEBA recognises that certain clean-up options may cause a net negative environmental impact in comparison to the impact of leaving the spill to disperse and weather naturally or alternative response options. The key objective is to identify the response options that will result in minimal impacts and maximum recovery of the environment, considering the specific sensitivities of the resources that have been prioritised for protection. The NEBA will be undertaken by the Control Agency or under the direction of the EMT for spills in Commonwealth waters.

A NEBA may be either 'strategic' (pre-spill event) or 'operational' (post-spill event).

The following steps allow for an effective NEBA to be conducted:

Step 1

a. Identify potential spill impact area based on incident specifics, trajectory modelling and observations. Within the predicted impact area, identify the key characteristics of the habitats. This can be based on field observation, aerial photos and local knowledge.

Step 2

- a. Identify resources (human, ecological, economic, cultural etc) at risk at each of the different habitats within the impact area. During the NEBA, specific consideration must be given to formally managed environment receptors and relevant formal management advice:
- South-east Commonwealth Marine Reserves Network Management Plan 2013-23 (Director of National Parks 2013).
 Response activities will not be conducted in a manner inconsistent with the objectives of the respective zones of the AMPs and the principles of the IUCN Area Categories applicable to the values of the AMPs.
- State protected areas management plans see relevant EP.
- Conservation Advice / Recovery Plans (see relevant EP and Appendix H) that:
 - Identify pollution as a key threat.
 - Identify habitats degradation/modification as threat, which may be consequence of accidental release of hydrocarbon.
 - Identify the following conservation actions:
 - Minimise chemical and terrestrial discharge.
 - Ensure spill risk strategies and response programs include management for turtles and their habitats, particularly in reference to 'slow to recover habitats', e.g. nesting habitat, seagrass meadows or coral reefs.
 - Ensure appropriate oil-spill contingency plans are in place for the subspecies' breeding sites which are vulnerable to oil spills.
 - Implement measures to reduce adverse impacts of habitat degradation and/or modification.
- Cultural heritage including First Nations see relevant EP.

Based on template: AUS 1000 IMT TMP 14376462_Revision 3_Issued for Use _06/03/2019_LE-SystemsInfo-Information Mqt.

Step 3

a. Assess the potential impact from the spill on each of the resources at risk based on severity of impact and predicted recovery time. This is assuming no response to the spill.

CDN/ID 18986979

b. A precautionary approach should be adopted, assuming that the entire site will be impacted by oil and that this will persist at the site for at least 24 hours. However, in certain situations the behaviour of the spill may be more accurately predicted, and this information should be used when assessing potential impacts. The second assumption that must be agreed is whether the percentage of a species or resource impacted relates to the local (site), regional or even global (in the case of endangered species) population. This does not necessarily need to be consistently applied to all resources at the site. For example, it may be considered that if a resource is very abundant regionally then it is not significant enough at a particular site to warrant a high level of concern even though it may be seriously impacted at that site.

Step 4

- a. Review the site-specific advantages and disadvantages of the different response options available, using natural recovery as a baseline. The predicted effect, likely impact, and recovery time of the various response options on each of the resources must be assessed.
- b. In the case of a hydrocarbon spill from Beach activities or operations impacting State waters and/or lands, it is expected that the Control Agency would undertake an operational NEBA, with support from Beach as requested, in determining the most appropriate response actions in accordance with the National Plan or State plan as applicable. Under the National Plan, Environmental Science Coordinators contribute advice on likely environmental outcomes of each response option to the spill planning team based on a NEBA approach.
- c. As part of the response planning process, Beach has conducted a strategic NEBA (Table 8-2). As part of the due diligence process, Beach shall also conduct an operational NEBA in consultation and agreement with the Control Agency regarding the results of that assessment and recommendations for response activities. Additionally, information from the NEBA may be used to help inform requirements for environmental monitoring relating to anticipated impacts from the spill and any response activities. Beach's operational NEBA assessment would be conducted by an environmental professional with experience in oil spill planning and response.

8.2 Strategic NEBA

Table 8-2 summarises the response strategies that are relevant (based upon the extent of hydrocarbon exposure) and feasible or potentially feasible to implement for hypothetical spill scenarios associated with the Otway Offshore activities and a strategic pre-spill NEBA.

Table 8-2: Response Feasibility and Strategic NEBA

Scenario	Hydrocarbon Type	Response	Strategic NEBA	Key Operational Considerations
Vessel Spill	MDO	Source Control	Yes, source control always considered to provide net environmental benefit by virtue of reducing the overall spill volume.	Other marine users Other petroleum Operations / Titleholders
		Monitor & Evaluate	Indirect benefit by informing response strategies. Aerial and vessel surveillance to be mobilised to determine the extent and direction of L2/L3 spill.	EPBC Regulations 2000 – Part 8 Division 8.1 interacting with cetaceans Wildlife Marine Mammals Regulations 2009 (Vic)
		Assisted Natural Dispersion	No, value of the potential environmental benefit does not outweigh the operational logistics and safety requirements needed to implement the response.	Relevant Conservation Advice, Conservation Plans, Conservation Management Plans and Recovery Plans for nearshore and shoreline MNES.
		Protect & Deflect	Yes, potential net environmental benefit to coastal habitats, coastal ecology, and socio-economic receptors. Sitespecific operational NEBA required prior to undertaking	Include management for turtles and their habitats, particularly in reference to 'slow to recover habitats', e.g. nesting habitat, seagrass meadows or coral reefs.
		Shoreline Clean-up	response option. Yes, potential net environmental benefit to coastal habitats: sandy beaches & intertidal rocky platforms. Potential net benefit to shoreline birds and socio-economic receptors. Potential negative impact for coastal habitats: saltmarsh /	Consider breeding sites which are vulnerable to oil pollution. Implement measures to reduce adverse impacts of habitat degradation and/or modification. Other marine users and coastal communities
			seagrass & wetlands. Site-specific operational NEBA required prior to undertaking response option.	Refer to Tactical Response Plans
		Oiled Wildlife Response	Will occur (at the direction of State Control Agency) for all impacted species: cetaceans, pinnipeds, turtles & sea birds.	

Scenario	Hydrocarbon Type	Response	Strategic NEBA	Key Operational Considerations
			Coastal ecology: shoreline birds, pinniped haul-out sites & penguin colonies.	
	Gas Condensate	Source Control	Yes, source control always considered to provide net environmental benefit by virtue of reducing the overall spill volume.	
or Pipeline		Monitor & Evaluate	No direct net environmental benefit. Indirect benefit by informing response strategies.	
Loss of Gas Well Cond Control	Gas Condensate	Source Control	Yes. Source control always considered to provide net environmental benefit by virtue of reducing the overall spill volume. N.B. does not apply to CSS as this is not a feasible response option for well within the Otway and Bass Basins.	Other marine users Other petroleum Operations / Titleholders
		Monitor & Evaluate	Yes. Indirect benefit by informing response strategies. Aerial and vessel surveillance to be mobilised to determine the extent and direction of L2/L3 spill.	EPBC Regulations 2000 – Part 8 Division 8.1 interacting with cetaceans Wildlife Marine Mammals Regulations 2009 (Vic)
		Protect & Deflect	Yes, potential net environmental benefit to coastal habitats, coastal ecology and socio-economic receptors. Site-specific operational NEBA required prior to undertaking response option.	Relevant Conservation Advice, Conservation Plans, Conservation Management Plans and Recovery Plans for nearshore and shoreline MNES. Include management for turtles and their habitats, particularly
		Shoreline Clean-up	Yes, potential net environmental benefit to coastal habitats: sandy beaches & intertidal rocky platforms. Potential net benefit to shoreline birds and socio-economic receptors. Potential negative impact for coastal habitats: saltmarsh / seagrass & wetlands. Site-specific operational NEBA required prior to undertaking response option.	in reference to 'slow to recover habitats', e.g. nesting habitat, seagrass meadows or coral reefs. Consider breeding sites which are vulnerable to oil pollution. Implement measures to reduce adverse impacts of habitat degradation and/or modification.

Scenario	Hydrocarbon Type	Response	Strategic NEBA	Key Operational Considerations
		Oiled	Will occur (at the direction of State Control Agency) for all	Other marine users and coastal communities
		Wildlife	impacted species: cetaceans, pinnipeds, turtles & sea birds.	Refer to Tactical Response Plans
		Response	Coastal ecology: shoreline birds, pinniped haul-out sites & penguin colonies.	

8.3 Source Control

Source control is the primary and most effective form of spill response. In the event of an offshore hydrocarbon spill, the feasibility of controlling the spill from the source should always be considered, giving due consideration to logistical constraints and safety implications.

Source control equipment and resources available to Beach in the event of a LOWC are detailed in Appendix B. 1.

8.3.1 Vessel

For a vessel spill at sea, the Vessel Master shall implement the Shipboard Marine Pollution Emergency Plan (SMPEP) or Shipboard Oil Pollution Emergency Plan (SOPEP) (equivalent to class).

8.3.2 Pipeline / Platform

System pressures are monitored via the distributed control system (DCS) onshore, and the platform and pipeline can be shut down via the DCS or emergency shut down (ESD) can be implemented from the platform.

8.3.3 Loss of Well Control

Restoring well control is the primary objective under a LOWC scenario. The primary method of well control is via a dynamic well kill by intersecting the well bore below the release location via a relief well and circulating kill weight drilling fluid into the well bore, thus controlling the flow of hydrocarbons from the reservoir.

Refer to the well-specific Source Control Contingency Plan (SCCP) for the recommended source control strategies.

Relief Well

Drilling a relief well is the primary source control strategy for wells in the Otway and Bass Basins. Each well, or group of similar wells, has a Relief Well Plan detailing: the relief well strategy for each well or group of similar wells, anticipated timeframes to drill a relief well and resources available to implement the relief well strategy.

Beach anticipates the mobilisation of an alternate MODU to the Otway and Bass Basins and the successful intersection of a flowing well would take approximately 86 days. Details of the most suitable source control methods applicable to the specific wells will be detailed in well-specific Source Control Contingency Plan, inclusive of the relief well plan and dynamic kill modelling.

Well Kill Simulation

Blowout and relief well modelling shows a worst-case scenario of a 15 ppg (1.8 sg) kill mud pumped at approximately 64 bpm down the choke and kill lines of the relief well is sufficient to achieve a dynamic well kill based on intersecting the wells below the 9 5/8" casing shoe. The maximum pump pressure is less than 3,000 psi (4,600HP power requirement). It is important to highlight that the fracture strength of both the relief well and target well casing shoes are not exceeded in the simulated well kill modelling. The well kill can be achieved with one relief well.

Sensitivity of blowout scenarios has been done to demonstrate a lower bound of 11.3 ppg (1.35 sg) kill mud pumped at 33 bpm down the choke and kill lines of the relief well is sufficient to achieve a dynamic well kill. The maximum pump pressure is less than 3,000 psi (2,283 HP power requirement). The well kill can be achieved with one relief well.

Relief Well Locations

Two relief well sites have been identified for each location, even though modelling confirms only one relief well is required for the kill operation. This redundancy will give contingency in the event one of the relief well sites is deemed not accessible. Final sites will be chosen based on a risk assessment considering the actual conditions in the event of a LOWC.

Based on template: AUS 1000 IMT TMP 14376462_Revision 3_Issued for Use _06/03/2019_LE-SystemsInfo-Information Mqt.

Relief Well Targets

An intersection point as deep as possible, but above top of the reservoir, is preferable in order to achieve maximum frictional and hydrostatic pressure drop in the blowing wellbore. Steel is required in the blowout well in order to home in on the target using magnetic ranging techniques, hence the 9 5/8" casing shoe will be the deepest possible intersection point for an open hole blowout scenario.

The relief well may be drilled directly to the target, or alternatively a conventional strategy of approach and cross-by of the target well to facilitate detailed ranging and triangulation. Subsequently, the relief well should parallel the blowout well at close proximity. This section is used to align the relief well with the blowout well before intersecting at the planned kill point. The relief well designs are based on conservative directional drilling parameters.

MODU Selection

The Otway and Bass Basins are considered remote locations and therefore likely to have an impact on the time taken for a suitable rig to be mobilised to the relief well location. This timeframe has been built into the oil pollution modelling. rig broker reports are used to monitor the rig market on a monthly basis and, if required, assist in sourcing and contracting a suitable MODU, including whether the facility has a valid Australian Safety Case.

The rig broker can be contracted to identify and contract a suitably specified rig (including Australian Safety Case status) within 14 days. Note, a MODU mobilised from the NW Shelf or Singapore is likely to take 35 days. These periods have been factored into the relief well schedule within the well-specific relief well plans.

MODU selection for relief well drilling will be based on the following:

- Rating of well control equipment: Rigs considered shall have equipment rated to at least 10,000 psi to perform the required well kill.
- · Water depth: Rig being considered for relief well drilling must be rated for a minimum water depth of 60 m-100 m.
- Seabed conditions.
- · Rig with a valid Australian Safety Case.
- Proximity to the Otway and Bass Basins.
- Ability to engage in a mutual aid agreement with the operator.

Capping Stack System (CSS) Deployment

Rough sea states, including high waves and longer wave periods, can affect the safe operating limits of CSS deployment. The sea state can negatively impact the ability to safety deploy capping stack using a deck crane or A-frame located on the stern of the deployment vessel. Furthermore, if the vessel is experiencing too much heave due to wave action, the CSS could unintentionally hit the subsea wellhead during deployment causing damage to the equipment itself and to the wellhead. Thus, operating limits of acceptable sea states are required for deployment of the equipment for successful deployed in adverse sea state environments such as the Otway and Bass Basins. However, the gas plume environment in shallow water conditions is manifestly different to a deeper water environment due to the exclusion zone above the wellhead preventing vertical installation of the equipment. The feasibility analysis has confirmed that due to the technical complexity of deploying a CSS in shallow waters with a gas plume environment and harsh metocean conditions the use of a capping stack is not operationally suitable for Beach wells within the Otway and Bass Basins.

8.4 Monitoring and Evaluation

Understanding the behaviour and trajectory of hydrocarbon slicks is required for L2 and L3 spill scenarios to confirm the potential for environmental harm from the spill. There are a number of methods that can be used to monitor and

evaluate hydrocarbon spills including direct observation (surveillance by air, vessel or tracking buoys), manual calculations, or computer modelling. Each of these methods, including the triggers for their use, is discussed in the following sections.

8.4.1 Predicting spill trajectory

Manual calculations for estimation of spill trajectory will be used for an initial calculation in parallel with oil spill trajectory modelling (OSTM) to provide an accurate spill trajectory for the current weather conditions and type/volume of hydrocarbon spill.

For a L2 or L3 spill, trajectory modelling would be conducted based on real time spill and metocean data and this information would be used to refine the spill response planning and execution.

8.4.2 Aerial / Vessel surveillance

Estimation of hydrocarbon volume can be estimated using the Bonn Agreement Oil Appearance Code (BAOAC – Refer to Appendix D).

Aircraft provide a better platform than vessels for surveillance, and Beach would utilise this option in the event of a Level 2 or 3 spill to provide information on the location, extent, trajectory, and spill volume estimate.

Fixed-wing aviation support available to Beach in the event of a L2/L3 spill is detailed in Appendix B. 3. Trained oil spill observers would be engaged from AMOSC to undertake the observations.

Aerial observations would be discontinued (with only shoreline surveillance remaining) once no areas of metallic sheen or true oil colour were observed as this would indicate that the slick thickness was less than 5 microns throughout and therefore poses little risk of environmental harm and is not amenable for any on-water or shoreline clean-up techniques.

8.4.3 Satellite Tracking Buoys

These units can be used to track the movement and extent of a spill. Beach will obtain these units from AMOSC if deemed required during a response and may be used in parallel with aerial surveillance to track the extent of a spill.

8.5 Protection and Deflection

Deflection equipment such as booms can be deployed to deflect slicks from encroaching on environmentally sensitive areas. Absorbent type booms are a suitable secondary protection measures at environmental sensitive sites. The feasibility and effectiveness of these measures is largely dependent on calm sea conditions allowing for the deployment of booms and this response option is only warranted where shoreline resources or offshore infrastructure are at risk.

Priority response areas are identified in Section 4.4.

Detailed Tactical Response Plans (TRPs) have been developed for priority protection areas.

All protection and deflection operations within State waters shall be under the direction of the state control agency. Beach will support protection and deflection operations as direct by state control agency.

8.6 Shoreline Clean-Up

Shoreline clean-up strategies must be developed in consideration of the shoreline character, resources at risk, and nature and degree of oiling. In general, other strategies are considered prior to shoreline clean-up due to the immediate environmental impact, heavy resource requirement, health and safety concerns (i.e. manual handling, heat stress, fatigue, etc.), logistical complexities and waste management.

Shoreline clean-up of diesel or condensate is not generally feasible or beneficial in the high energy environments typical of the Victorian south coast, and any diesel would be highly weathered before it could make landfall and would be expected to have minimal environmental impacts.

The coastline of the Otway Basin is dominated by sheer sandstone cliffs, while the Bass Basin has sand and rock formations. Both coastlines have small and remote beaches which experience frequent heavy surf and swell. These locations rarely have vehicle that would allow for the deployment of clean-up equipment and teams. Any hydrocarbons on these shorelines will likely weather rapidly and be broken down by natural processes.

In the event shoreline impact, DTP would be the State Control Agency for the response within State waters or lands. Beach would support the response option as directed.

8.7 Oiled Wildlife Response (OWR)

8.7.1 Victorian State waters

Department of Climate Change, Energy, the Environment and Water (DEECA) (formerly DELWP) is the agency responsible for responding to wildlife affected by a marine pollution emergency in Victorian State waters. If an incident which affects or could potentially affect wildlife occurs in Commonwealth waters close to Victorian State waters, AMSA will request support from DEECA to assess and lead a response if required. DEECA's response to oiled wildlife is undertaken in accordance with the Wildlife Response Plan for Marine Pollution Emergencies (draft).

Beach will provide support for the response through provision of resources as requested by DEECA utilising existing contracts such as AMOSC.

AMOSC maintains oiled fauna kits.

Both DEECA and AMSA have local and regional oiled wildlife response capability that may be activated under the direction of DEECA.

Personnel may also be deployed under the direction of DEECA to undertake wildlife response activities in State jurisdiction.

DEECA responds to oiled wildlife notifications and has identified the following steps which must be taken when reporting wildlife affected by an oil spill. Refer to the **External Contacts Directory** for contacts details (Appendix A).

Notify the DTP Operational Duty Officer and the DEECA State Agency Commander immediately.

Notify AMSA if the oil spill occurs in Commonwealth waters and wildlife is affected.

Determine the exact location of the animal and provide accurate directions. Maintain observation until DEECA can deploy staff to the site.

Take response actions only as advised by DEECA or AMSA:

- Determine the exact location of the animal for accurate directions for appropriately trained wildlife response
 personnel. Maintain observation and keep people, dogs, and wildlife scavengers away until trained rescuers
 have arrived.
- Avoid handling or treating injured wildlife as this may cause further stress and poses a safety risk to untrained handlers.

8.7.2 Tasmanian State Waters

The Tasmanian Oiled Wildlife Response Plan (WildPlan) is administered is administered by the Wildlife Health and Marine (WHAM) of the Department of Natural Resources and Environment Tasmania (NRET) (formerly DPIPWE) and outlines priorities and procedures for the rescue and rehabilitation of oiled wildlife.

Wildlife rescue kits are held at the NRET offices within Tasmania.

Based on template: AUS 1000 IMT TMP 14376462_Revision 3_Issued for Use _06/03/2019_LE-SystemsInfo-Information Mqt.

To activate oiled wildlife response, contact NRET. Refer to the **External Contacts Directory** for contact details (Appendix A).

8.7.3 Commonwealth Waters

Beach will activate AMOSC and AMSA in the event of a Level 2 / 3 spill. Part of this activation will be the standby of OWR teams. AMOSC and AMSA both have on call personnel and equipment who can be activated if necessary. The Oil Spill Trajectory Modelling (undertaken by RPS APASA via AMOSC contract) will determine the direction of the spill and the potential interaction of any wildlife. Fixed-wing aircraft would be mobilised via Babcock and will be used to observe any slick. If it is safe to do so, vessels will be mobilised to the slick area.

To activate AMSA and AMOSC, refer to the External Contacts Directory for contact details (Appendix A)

To notify the DCCEEW of oiled or potentially oiled wildlife in Commonwealth waters, contact DCCEEW and the Director of National Parks, refer to the **External Contacts Directory** for contact details (Appendix A)

8.8 Waste Management

8.8.1 Disposal of Waste

Of the modelled worst-case discharge scenarios, only a near-shore diesel spill from a vessel collision or a full LOWC is predicted to result in actionable thresholds of shoreline hydrocarbon exposure. Likewise, these scenarios also have the potential for waste generation from oiled wildlife response.

8.8.2 Waste Management Methodology

This section provides context for the potential scale of waste that may be generated during oil pollution response operations.

During clean-up and oil recovery operations, the type and amount of waste generated will depend on the location and recovery method (see Table 8-3).

Table 8-3: Waste Volume Calculation

Location	Hydrocarbon: Waste volume	Comments
Offshore recovery	1: 3	Inefficiency of recovery systems causing higher levels of water to oil ratio intake.
Shoreline clean-up	1: 10-20 Significant increase in waste volume due to collection of surro environments.	

In the event of a clean-up operation, temporary waste handling bases will be set up at designated staging areas such as Port Welshpool. Beach in conjunction with its current waste management contractor will determine the suitability of temporary storage facilities for the collected hydrocarbons and oily debris. Table 8-4 summarises packing, storing and disposal of different types of waste that Beach's EPA licensed waste contractor, can support.

The transport of waste material may be required at sea, from sea to land and on land to on land, liquid transport trucks, flatbed trucks, dump trucks and gully suckers can be utilised to transport waste material through Beach's licensed waste contractor.

Table 8-4: Waste Category, Storage, Disposal and Treatment Options

Waste category	Packing & temporary onsite storage	Disposal & treatment ⁵	
Oiled Liquids	Oil field tanks (fast tanks)	Recovery and recycling	
	IBC	Bioremediation/land farming ³	
	Tank trucks	Incineration/land filling ²	
	Livestock tanks		
	Sealed oil drums		
	Lined skips/pits ¹		
Oiled man-made	Lined skips	Recovery and recycling	
materials	Lined earthen pits or berms ¹	Incineration/land filling ²	
	Industrial waste bags		
	Plastic trash bags		
	Sealed-top drums		
Oiled naturally	Lined skips	Recovery and recycling	
occurring organic	Lined earthen pits or berms ¹	Bioremediation/land farming ³	
materials	Industrial waste bags	Incineration/land filling ²	
	Plastic trash bags		
	Sealed-Top drums		
Oiled dead	Industrial waste bags	Incineration/land filling ²	
wildlife/birds ⁴	Plastic trash bags		

- 1. Lined pits for the storage of oiled wastes cannot be constructed within a National Park due to the sensitivity of the location. The potential impacts on subterranean fauna and aquifers must be considered at all other locations.
- 2. Incineration and land filling will only occur at appropriately licensed waste disposal facilities
- 3. Suitable areas to be identified in consultation with local and state authorities.

Based on template: AUS 1000 IMT TMP 14376462_Revision 3_Issued for Use _06/03/2019_LE-SystemsInfo-Information Mqt.

- 4. Wildlife and birds are collected by those trained in wildlife recovery. All dead wildlife and birds must be segregated. Some wildlife carcasses may need to be retained for scientific purposes. DEECA and/or DPIPWE will provide direction if this is required.
- 5. Sorted by most preferred to least preferred method

8.9 Environmental Monitoring

The Offshore Victoria Operational and Scientific Monitoring Plan (OSMP) provides a framework for Beach's environmental monitoring response for Level 2 and Level 3 offshore hydrocarbon spills from their petroleum activities undertaken in the Otway and Bass Basins.

Oil spill monitoring has been divided into two types:

- Operational monitoring which collects information about the spill and associated response activities to aid planning
 and decision making during the response or clean-up operations. Operational monitoring typically finishes when the
 spill response is terminated.
- Scientific monitoring (also known as Type II or recovery phase monitoring) which is focussed on non-response
 objectives and evaluating environmental impact and recovery from the spill and response activities. Scientific
 monitoring may continue for extended periods after a spill response is terminated.

CDN/ID 18986979

Operational monitoring studies may be implemented in conjunction with relevant response strategies as described in this OPEP (e.g. Monitoring and Evaluation, Protection and Deflection, Shoreline Clean-up, and Oiled Wildlife Response (OWR)).

9 Spill Response Environmental Performance Outcomes, Standards & Measurement Criteria

Table 9-1: Spill Response Environmental Performance Outcomes, Standards and Measurement Criteria

Environmental Performance Outcome	Environmental Performance Standard	Responsible Person	Measurement Criteria
Response Capability			
Beach maintain trained and competent EMT and CMT personnel for the duration of the activity.	Training and Competency Beach maintain trained and competent EMT and CMT personnel as per Section 11.	Crisis, Emergency & Security Advisor	Training and competency records
Source Control			
Isolation of spill source & cessation of spill to sea from vessel spill	SOPEP/SMPEP All vessels contracted by Beach within the Otway Basin shall have an SOPEP / SMPEP (appropriate to class).	Vessel Owner / Operator	Pre-mobilisation inspection records demonstrate vessel SOPEP / SMPEP in place prior to vessel entering the field
Beach has appropriate source control plans in place prior to undertaking drilling activities	 Source Control Plans Prior to undertaking drilling activities Beach shall have: A NOPSEMA accepted WOMP for each well prior to drilling and throughout the production phase detailing the controls in place to restore well integrity in the event of a LOWC incident. A well specific Source Control Contingency Plan (SCCP) inclusive of relief well plan demonstrating source control response arrangements are in place to:	Offshore Wells Manager	Documented NOPSEMA accepted WOMP prior to drilling Documented well specific SCCP inclusive of Relief Well Plan prior to drilling
Beach maintains capability to effectively implement well control	 Well Control Resources Prior to undertaking drilling activities Beach shall; Be a signatory to the APPEA Memorandum of Understanding: Mutual Assistance. Maintain contractual agreements with well control specialists to supply specialist personnel and equipment to facilitate source control activities. Maintain agreements with Vessel / Rig Broker(s) to access suitable response support vessels and alternate MODU(s). Have enough and suitably qualified personnel, or knowing have access to enough personnel, to form and maintain the Source Control Incident Management Team (SCIMT) for the expected 86-day duration of a LOWC incident. Have enough equipment and consumables, or knowingly have access to enough equipment and consumables, to effectively intersect a flowing well. 	Offshore Wells Manager	Signed copy of APPEA Memorandum of Understanding: Mutual Assistance Well Control Specialist contract(s) in place Vessel / MODU Broker reports available Register of SCIMT members and roster in place
Beach validates source control capability is accessible and available in a timely manner	Spill Response Exercises – Source Control Prior to undertaking drilling activities within the Otway Basin, and annually thereafter, Beach shall undertake a source control exercise ensuring arrangements are in place to: • Effectively apply the SCCP in a hypothetical LOWC event.	Offshore Wells Manager / Crisis, Emergency & Security Advisor	Exercise records confirm pre-drill and annual source control capability testing

Environmental Performance Outcome	Environmental Performance Standard	Responsible Person	Measurement Criteria
	 Initiate the APPEA Memorandum of Understanding: Mutual Assistance via APPEA members and confirm a suitable alternate MODU could be engaged within 2 weeks of a hypothetical LOWC event. 		Exercise records confirm access to enough source control equipmen and personnel within timeframes specified within well specific SCCPs and relief well plans
	 mobilise Well Control Specialists to Adelaide within 3 days of a hypothetical LOWC event. 		Exercise records confirm emergency communications protocols in place and effective
	 Contract suitable support vessels within 2 weeks of a hypothetical LOWC event. 		Rig and vessel exercise / drill records
	 Initiate the SCIMT within 2 hours of a hypothetical LOWC event and maintain the SCIMT (to the structure detailed within the well specific SCCP) for an expected 86-day LOWC event. 		
	 Access enough equipment and consumables to effectively intersect a flowing well based upon the relief well strategy detailed within the well specific relief well plan 		
	Prior to undertaking drilling activities in the Otway and Bass Basins, Beach shall test emergency communications protocols between:		
	MODU and National Response Centre (NRC).		
	EMT, CMT and SCIMT.		
	EMT and Regulatory authorities / Control Agencies.		
	 EMT / SCIMT and source control response providers. 		
	Beach shall validate that all contracted MODUs and vessels have undertaken exercises and spill drills in accordance with their approved SOPEP / SMPEP or equivalent.		
Monitoring and Evaluation			
Beach maintains capability to effectively	Monitoring & Evaluation Resources	Crisis, Emergency & Security Advisor	AMOSC service contract in place
implement monitoring & evaluation	Beach shall:		AMOSC equipment and personnel audited by Beach
	Maintain a service contract with AMOSC to enable access to AMOSC personnel		Aviation contracts in place
	and equipment and other AMOSC Members personnel (AMOSC Core Group) and		OSTM contract in place (under AMOSC contract or direct)
	equipment under mutual aid arrangements.		Vessel / MODU Broker reports available
	 Validate AMOSC on call roster to ensure trained aerial observers can be available within 4 hours for deployment. 		Record of spill tracking buoy aboard MODU
	 Maintain a contract with a fixed-wing aircraft operator enabling mobilisation of aircraft for aerial monitoring within 90 min of initiation. 		
	 Maintain contractual arrangements to access Oil Spill Trajectory Monitoring service providers, either directly or via AMOSC. 		
	Maintain arrangements with a Vessel Broker to gain access to surveillance vessels.		
	 Maintain an oil spill tracking buoy aboard the MODU during offshore drilling activities for ready deployment during a L2/L3 spill event. 		
Risks managed from monitoring &	Risk Assessment	EMT Leader	Documented risk assessment
evaluation	In consultation with State Control Agency and relevant stakeholders, and prior to undertaking monitoring & evaluation operations, Beach shall undertake an operational NEBA and risk assessment (Beach's Risk Assessment Process will be used unless otherwise directed) to mitigate potential impacts to:		Consultation records

Environmental Performance Outcome	Environmental Performance Standard	Responsible Person	Measurement Criteria
	Marine fauna including listed migratory species.		
	Commercial shipping.		
	Aviation.		
	Socio-economic receptors.		
Beach implements monitoring &	Implement Monitoring & Evaluation	EMT Leader	Incident records confirm monitoring and evaluation undertaken
evaluation to inform spill response for L2/3 spills	Beach shall implement monitoring and evaluation (as per Section 9.1.2 or as directed by the Control Agency) during a L2/L3 oil pollution emergency or as requested by State Control Agency where State waters are, or have the potential to be, impacted.		during L2 / L3 spill event.
Monitoring undertaken	Operational Monitoring	EMT Leader	Monitoring records maintained
During monitoring and evaluation operations Beach shall implement operational monitoring in alignment with the Offshore Victoria Operational and Scientific Monitoring Plan (OSMP) (CDN/ID S4100AH17908).			
Shoreline Clean-up			
Beach maintains capability to effectively	Shoreline Clean-up Resources	Crisis, Emergency & Security Advisor	AMOSC service contract in place
assess shorelines and implement shoreline clean-up	Beach shall:		AMSA engagement records regarding access to NRT and NRST
	 Maintain a service contract with AMOSC to enable access to AMOSC personnel and equipment and other AMOSC Members personnel (AMOSC Core Group) and equipment under mutual aid arrangements. 		Waste Management contract in place
	 Validate AMOSC on call roster to ensure trained in shoreline assessment can be available within 4 hours for deployment. 		
	 Prior to drilling in the Otway Basin, engage with AMSA regarding potential access arrangements to the National Response Team (NRT) and National Response Support Team (NRST) in the event of an oil pollution emergency. 		
	 Maintain a contract with licenced waste contractors and licenced waste facilities to enable appropriate disposal / treatment of oil contaminated waste. 		
Shoreline Assessment undertaken	Shoreline Assessment	EMT Leader	Shoreline assessment records inform response priorities and
	In consultation with State Control Agency, an assessment shall be undertaken of affected and potentially affected shorelines to establish response priorities and outcomes when developing Incident Action Plans (IAPs).		outcomes within IAPs
Monitoring undertaken	Operational Monitoring	EMT Leader	Monitoring records indicate monitoring undertaken in accordance
	During shoreline clean-up operations Beach shall implement operational monitoring in alignment with the Offshore Victoria Operational and Scientific Monitoring Plan (OSMP) (CDN/ID S4100AH17908).		with NOPSEMA accepted OSMP
Shoreline clean-up present net	NEBA	EMT Leader	Documented NEBA
environmental benefit	Beach shall jointly undertake a NEBA with State Control Agency and only implement shoreline clean-up where a net environmental benefit is agreed with the Control Agency.		Communications records
Risks managed from shoreline clean-up operations	Risk Assessment	EMT Leader	Documented risk assessment

Environmental Performance Outcome	Environmental Performance Standard	Responsible Person	Measurement Criteria
	In consultation with State Control Agency and relevant stakeholders, and prior to undertaking shoreline clean-up operations, Beach shall undertake a risk assessment (Beach's Risk Assessment Process will be used unless otherwise directed) to mitigate potential impacts to: • Shoreline habitats • Shoreline communities • Oiled wildlife • Cultural heritage sites • Socio-economic receptors		
Relevant access authority obtained	Site Access In consultation with State Control Agency, access authority from relevant stakeholders shall be obtained prior to undertaking shoreline clean-up operations.	EMT Leader	Records of access authority
Tactical Response Plans developed	 Tactical Response Plans Prior to undertaking drilling activities in the Otway Basin, Tactical Response Plans (TRPs) shall be developed for all priority protection areas where predicted shoreline hydrocarbon loading exceeds 100 g/m² within 7 days and include: Site Information: site location description and map, site access description and map, site specific logistical / access constraints, key ecological and socio-economic sensitivities within the area, nearby facilities and services. Response Information: response strategies and tasks, site overview and maps, response checklists, site establishment information, local information including contact details of key stakeholders, detailed task checklists, resource requirements (personnel / vehicles / vessels / equipment / site support). 	Crisis, Emergency & Security Advisor	Documented TRPs for all priority protection areas
Oiled Wildlife Response			
Beach maintains capability to effectively implement oiled wildlife response	 Oiled Wildlife Resources Beach shall: Maintain a service contract with AMOSC to enable access to AMOSC personnel and equipment and other AMOSC Members personnel (AMOSC Core Group) and oiled wildlife response equipment under mutual aid arrangements. Validate AMOSC on call roster to ensure trained oiled wildlife responders can be available within 4 hours for deployment. Prior to drilling in the Otway Basin, engage with AMSA regarding potential access arrangements to the National Response Team (NRT) and National Response Support Team (NRST) and addition oiled wildlife response equipment in the event of an oil pollution emergency. Maintain a contract with licenced waste contractors and licenced waste facilities to enable appropriate disposal / treatment of oil contaminated waste. 	Crisis, Emergency & Security Advisor	AMOSC contract in place AMSA engagement records regarding access to NRT and NRST Waste Management contract in place

Environmental Performance Outcome	Environmental Performance Standard	Responsible Person	Measurement Criteria
Required notifications undertaken	Notifications	Emergency Management Liaison Officer	Communications records
	Beach shall notify State Control Agency (DTP), DEECA, DCCEEW, and AMSA as soon as possible after a spill that has, or has the potential to, affect wildlife in either State or Commonwealth waters.		
Operational monitoring undertaken	Operational Monitoring	EMT Leader	Monitoring records
	Beach will implement, via scientific monitoring consultants, the following operational monitoring in alignment with the Offshore Victoria Operational and Scientific Monitoring Plan:		
	Study O3: Oiled wildlife surveillance		
Shoreline clean-up present net	NEBA	EMT Leader	Documented NEBA
environmental benefit	Beach shall jointly undertake a NEBA with State Control Agency (DTP) and DEECA and only implement oiled wildlife response where a net environmental benefit is agreed with the DEECA.		Communications records
Risks managed from shoreline clean-up	Risk Assessment	EMT Leader	Documented risk assessment
operations	In consultation with State Control Agency, DEECA and relevant stakeholders, and prior to undertaking oiled wildlife response, Beach will undertake site-specific risk assessment and mitigate potential impacts to:		Consultation records
	Shoreline habitats		
	Shoreline communities		
	Oiled wildlife		
	Cultural heritage sites		
	Socio-economic receptors		
Authority to handle wildlife obtained	Fauna Handling	EMT Leader	Consultation records
	In consultation with DEECA, only authorised responders shall handle and treat oiled wildlife.		Licencing records.
Monitoring undertaken	Operational Monitoring	EMT Leader	Monitoring records indicate monitoring undertaken in accordance
	During oiled wildlife response Beach shall implement operational monitoring in alignment with the Offshore Victoria Operational and Scientific Monitoring Plan (OSMP) (CDN/ID S4100AH717908).		with NOPSEMA accepted OSMP
Waste Management			
Waste management appropriate	Waste Management Plan	EMT Leader	Documented Waste Management Plan
	Site-specific waste management plans will be developed in consultation and agreement with the EPA, DTP REC and the land custodian / owner.		Consultation records
Waste storage appropriate	Waste Storage	EMT Leader	Documented Waste Management Plan
	Waste storage arrangements will be agreed with the Beach Waste Management Contractor in consultation and agreement with the EPA, DTP REC and the custodian / owner and will be:		Consultation records

Environmental Performance Outcome	Environmental Performance Standard	Responsible Person	Measurement Criteria
	Fully bunded		
	• Secured		
	• Supervised		
Waste disposal appropriate Waste Facility		EMT Leader	Documented waste manifest
	Wastes will be segregated and manifested to ensure they are sent to an appropriately		Licenced waste Contractors & waste facilities.
	licenced waste facility as agreed with the EPA.		Consultation records
Waste transport appropriate	Waste Transport	EMT Leader	Documented waste manifest
	Wastes will be transported by correctly permitted vehicles to licenced waste facilities in		Licenced waste transporters
	accordance with Victorian EPA requirements.		Consultation records

10 On-Going Response Preparedness and Exercises

10.1 OPEP Review

The plan shall be reviewed and updated as necessary in response to one or more of the following:

- Annually.
- · When major changes which may affect the oil spill/pollution response coordination or capabilities have occurred.
- Routine testing of the plan if gaps are identified within the plan.
- After an actual emergency.
- If Beach's spill risk profile changes significantly due to additional activities or operations.
- Changes in COVID-19 measures or restrictions.

The review of the plan shall consider external influences including:

- Change in any relevant legislation.
- COVID-19 measures or restrictions.
- Advice from the government relating to the conservation of listed species.
- Updates to State or Australian Marine Park management plans.
- Changes in fisheries management or other socio-economic features of the environment.
- New knowledge about the receiving environment in bioregional profiles or published scientific literature that may contribute to environmental baselines or data collection methods.
- Change in State or Commonwealth oil spill response arrangements and resources.

10.2 Testing Arrangement

In accordance with Regulation 14 (8A) & (8C) of the OPGGS(E) Regulations the response arrangements within this OPEP will be tested:

- When they are introduced.
- · When they are significantly amended.
- · Not later than 12 months after the most recent test.
- if a new location for the activity is added to the EP after the response arrangements have been tested, and before the next test is conducted testing the response arrangement in relation to the new location as soon as practicable after it is added to the plan.
- If a facility becomes operational after the response arrangements have been tested and before the next test is conducted testing the response arrangements in relation to the facility when it becomes operational.

The effectiveness of response arrangements will be measured by the performance standards detailed in Table 9-1 for each exercise type and take into account any COVID-19 measures or restrictions. Exercises will be documented, and corrective actions/recommendations tracked to closure.

A log shall be maintained during all oil pollution response exercises including a record of the effectiveness and timeliness of the response against the objectives of the exercise.

Where objectives are not met, or potential improvements have been identified during an exercise, these learnings shall be recorded and retained for inclusion into the subsequent revision of this OPEP.

Where significant deficiencies are identified in the effectiveness or timeliness of response arrangements as identified within this OPEP, this OPEP shall be updated within one month of the exercise to address the identified issues.

As required by the Environment Regulation 14(8A), the testing must relate to the nature and scale of the risk of oil pollution relevant to the activity.

Testing arrangements appropriate to the nature and scale of each activity covered by this OPEP are included in Table 10-1.

In accordance with Regulation 14 (8C) (d) and (e), these arrangements are also designed to provide for:

- The various locations of Beach facilities and activities in the Otway and Bass Basins.
- Response arrangements in relation to each of the facilities and activities.

Not all spill preparedness and response testing environmental performance outcomes will be tested simultaneously. The frequency of testing will relate to the potential spill level, spill risk and complexity of response.

Table 10-1: Spill Preparedness and Response Testing Environmental Performance Outcome, Standards and Measurement Criteria

Environmental Performance Outcome	Environmental Performance Standard	Testing Timing / Frequency	Responsible Person	Participants	Measurement Criteria
Vessel Operation	ns (Level 1 / 2 spill)				
Response systems functioning	base, MODU and offshore vessels shall be field O		Beach Contract Owner	Shore base MODU Vessel(s)	Exercise records confirm effective communications
Procedures in place and appropriate	Beach shall validate that each vessel within field has a SOPEP / SMPEP.	Prior to arrival in field	Beach Contract Owner	Vessel(s)	Vessel inspection / audit records confirm SOPEP / SMPEP in place
appropriate	 Beach EMT shall test the effectiveness of OPEP & OSMP in guiding spill response and remediation based upon: Notification timing and completeness. Timeliness of response according to predicted response timing. Availability of response personnel. Training and competency of response personnel 	Approximately ¹ one month prior to drilling in field and then annually	Crisis, Emergency & Security Advisor	EMT on call roster AMOSC Monitoring Provider	Exercise records confirm OPEP / OSMP effective
	Beach shall test the effectiveness of Emergency Response Plan in guiding EMT to fulfil roles and responsibilities.	Annually	Crisis, Emergency & Security Advisor	EMT	Exercise records conform all EMT able to fulfil

¹ Timing of ant testing will be determined based on the availability of the crew who will be involved in the activity with the time required to implement any changes.

Environmental Performance Outcome	Environmental Performance Standard	Testing Timing / Frequency	Responsible Person	Participants	Measurement Criteria	
					allocated roles & responsibilities	
Contractual arrangements in place to obtain equipment & people	Beach shall validate contractual arrangements with external service providers the capability of each service provider to respond according to scope.	Approximately ¹ one month prior to drilling in field and then annually	Crisis, Emergency & Security Advisor	Contract Owner(s) Service Providers	All required contracts in place	
Equipment available in a timely manner	Beach shall validate equipment stock levels and deployment times from AMOSC (desktop) based upon those presented within this OPEP.	At least one month prior to drilling in field and then annually	Crisis, Emergency & Security Advisor	Contract Owner AMOSC	Written confirmation of AMOSC capability	
Appropriately trained people available	Beach shall validate the capability of environmental monitoring providers to ensure they continue to meet Beach requirements based upon company spill risk profile and potential monitoring scope of work (desktop).	Upon contract renewal	Crisis, Emergency & Security Advisor	Contract owner(s) Monitoring Providers	Written confirmation of Environmental Consultant capability to implement OSMP	
	Internal and external training requirements for EMT validated (desktop).	Approximately ² one month prior to drilling in field and then annually	Crisis, Emergency & Security Advisor	Leaning & Development	Training records in place and meet capability requirements	

² Timing of ant testing will be determined based on the availability of the crew who will be involved in the activity with the time required to implement any changes.

Environmental Performance Outcome	Environmental Performance Standard	Testing Timing / Frequency	Responsible Person	Participants	Measurement Criteria	
Pipeline and Pla	tform Operations (Level 1 / 2 spill) as above	plus				
Response systems	Emergency communications shall be tested between ERT and EMT.	Annually	Crisis, Emergency & Security Advisor	ERT EMT	Exercise records confirm effective communications	
functioning	Emergency notifications between EMT and Regulator(s) tested (including regulatory timeframes).	Annually	Crisis, Emergency & Security Advisor	EMLO EMT Regulators	Exercise records confirm effective communications and notification timeframes met	
Contractual arrangements in place to obtain equipment & provider to respond according to scope.		Annually	Crisis, Emergency & Security Advisor	Contract Owner(s) Service Providers	All required contracts in place	
Drilling (Level 2	/ 3 LOWC) as above plus					
Response systems functioning	Emergency communications between the MODU and EMT / SCIMT tested.	At least one month prior to drilling in field and then 6- monthly	Crisis, Emergency & Security Advisor	MODU EMT / SCIMT	Exercise records confirm effective communications	
	Emergency notifications between EMT and Regulator(s) tested (including regulatory timeframes).	At least one month prior to drilling in field and then annually	Crisis, Emergency & Security Advisor	EMLO EMT / SCIMT Regulators	Exercise records confirm effective communications and notification timeframes met	
	Communication systems and methods between CMT / EMT Leader / SCIMT Leader / EMT members tested.	At least one month prior to drilling in field and then 6- monthly	Crisis, Emergency & Security Advisor	CMT / EMT/ SCIMT	Exercise records confirm effective communications	

Environmental Performance Outcome	Environmental Performance Standard	Testing Timing / Frequency	Responsible Person	Participants	Measurement Criteria
	OSTM arrangements tested.	Approximately ¹ one month prior to drilling in field and then annually	Crisis, Emergency & Security Advisor	AMOSC OST Service Provider	Exercise records confirm ability to initiate OSTM
Procedures in place and appropriate	Beach shall test readiness or arrangements to implement the relief well plan under the APPEA MoU.	Approximately ¹ one month prior to drilling in field and then annually	Crisis, Emergency & Security Advisor	SCIMT APPEA Well Control Specialists	Exercise records confirm relief well plan in place & tested
	Beach shall test the effectiveness of Source Control Contingency Plan guiding SCIMT to fulfil roles and responsibilities.	Approximately ¹ one month prior to drilling in field and then annually	Crisis, Emergency & Security Advisor	SCIMT	Exercise records conform all EMT able to fulfil allocated roles & responsibilities
Equipment available in a timely manner to respond to a L2 / L3 LOWC	Beach shall test logistics pathways for mobilisation & deployment of L2 / L3 equipment, including support vessels and suitable MODUs validated (desktop).	Approximately ¹ one month prior to drilling in field and then annually	Crisis, Emergency & Security Advisor	MODU / Rig Broker SCIMT Other Operator(s) under MoU	Exercise records confirm logistics pathways open and likely to facilitate deployment within anticipated timeframes
Appropriately trained people available to respond to a L2	Validation Well Control Specialists capability continues to meet Beach requirements based upon company spill risk profile (desktop).	Approximately ¹ one month prior to drilling in field and then annually	Crisis, Emergency & Security Advisor	Well Control Specialists Learning and Development	Written confirmation of Well Control Specialists capability
L3 LOWC	Internal and external training requirements for the SCIMT validated (desktop).	Approximately ¹ one month prior to drilling in field and then annually	Crisis, Emergency & Security Advisor	Learning and Development	Training records in place and meet capability requirements

CDN/ID 18986979

11 Training and Competency

All personnel who have been assigned Beach EMT roles are required to be conversant with their roles and associated responsibilities as defined within the EMP and OPEP.

All personnel with specific roles or responsibilities within the Beach CEM Framework shall receive appropriate levels of training and ongoing development commensurate with the responsibility and associated accountabilities required of each position. See Figure 5-3 and Figure 5-4 for the composition of the Beach CMT and EMT.

A Crisis and Emergency Management Team Capability Matrix is managed and updated by the Senior Capability Advisor. A summary of related training and competency requirements for the core EMT personnel is provided in Table 11-1.

Beach maintains an on-call roster of a full EMT per shift (Friday to Friday) with four EMTs on rotation but have a redundancy of additional appropriately trained and qualified staff.

Beach has identified the minimum number of personnel per position to appropriately implement an initial response to an oil spill/pollution event. The minimum number of trained personnel per position for an initial response account for shift rotation (i.e. night and day shift rotations). The number should be used as guidance, as the EMT is expected to expand and collapse depending on the spill scenario and EMT requirements.

In addition to the internal capability of trained oil spill responders, Beach also has access to external, trained spill responders and resources which allow Beach to reach the minimum personnel numbers required for an adequate CEM capability (as described in Section 5.3). Indication of whether the initial response role will be filled by a Beach trained responder or an external trained responders (e.g. AMOSC) is also outlined in Table 11-1.

AMOSC Oil Spill Response Specialist will require training as per the AMOSC training and competency training.

AMOSC Core Group Oil Spill Responders are industry personnel that require AMOSC Core Group Workshop (refresher training undertaken every two years), AMOSC IMO L1 and IMO L2 training.

AMSA's NRT is trained and managed in accordance with the National Response Team Policy, approved by the National Plan Strategic Coordination Committee (AMSA, 2021).

Based on template: AUS 1000 IMT TMP 14376462_Revision 3_Issued for Use _06/03/2019_LE-SystemsInfo-Information Mgt.

Table 11-1: Training Requirements for EMT Capability

			Training Course Na	me			
EMT Requirements	Minimum Personnel Required*	Initial Resource Provider	PMAOMIR320 (Manage Incident Response Information)	PMAOMIR418 (Coordinate Incident Response)	Management (IMO L2 or equivalent)	Command & Control (IMO L3 or equivalent)	OPEP Specific Introduction
EMT Roles							
EMT Leader	2	Beach	✓	✓		✓	✓
EMT Deputy	2	Beach	✓	✓		✓	✓
EMLO	2	Beach / External					✓
Health & Safety Officer	2	Beach	✓		✓		✓
Operations Lead	2	Beach	✓		✓		✓
Logistics Lead	2	Beach	✓		✓		✓
Planning Lead	2	Beach	✓		✓		✓
Environment Lead	2	Beach / External			✓		
Finance Lead	2	Beach					✓
Duration of Training	9		4 days	4 days	4 days	4 days	2 hours
Frequency of training	ng / exercise		Lifetime validation, however, Beach require revalidation every 4 years	Lifetime validation, however, Beach require revalidation every 4 years	3 years, full course	3 years, full course	Annually
Trainer			RTO	RTO	AMOSC	AMOSC	CES Advisor (TAEIV)

CDN/ID 18986979

*Minimum personnel required is based number required to activate the initial EMT in response to a spill, accounting for a two-team system to allow for shift rotation. Information obtained from the IMT resourcing and capability assessment conducted by AMOSC.

Note: additional SME training, Pre-Spud exercises, additionally requested role specific training, training on EMQNet occur as required throughout the year, CMT exercises for CMT only scenarios, Business Continuity and IT Disaster Recovery events occur and are captures in the relevant documents and recorded as part of Beach's Training and Capability requirements. All activities are recorded on CMO, and recommendations are captured and actioned recorded via this means.

12 Record Keeping

All consultation correspondence, written reports (including monitoring, audit and review reports) such as emergency exercise logs used to record the effectiveness and timeliness of the response against the objectives of the exercise, or any other record relating to the environmental performance of this OPEP must be retained for a minimum of 5 years following the cessation of activities within the scope of this OPEP.

All records must be stored in a way that makes retrieval of the document or record reasonably practicable.

13 List of Abbreviations

Definitions of terms used in this document:

Abbreviation	Definition
AMOSC	Australian Marine Oil Spill Centre
AMSA	Australian Maritime Safety Authority
CEM	Beach Emergency's Crisis and Emergency Management Framework
CMP	Crisis Management Plan
CMT	Crisis Management Team
СМО	Beach's incident and action reporting software
CSS	Capping Stack System
СхТ	Crisis Communications Team
DCS	Distributed Control System
DCCEEW	Department of Climate Change, Energy, the Environment and Water
DotEE	(Commonwealth) Department of the Environment and Energy
DELWP	(Victorian) Department of Environment, Land, Water and Planning
DEECA	(Victorian) Department of Energy, Environment and Climate Action (formerly Victorian Department of Jobs, Precincts and Regions)
DEECA: ERR	Victorian Department of Energy, Environment and Climate Action: Earth Resources Regulation
DJPR EMB	(Victorian) Department of Jobs, Precincts and Regions – Emergency Management Branch now DEECA
DJPR ERR	(Victorian) Department of Jobs, Precincts and Regions – Earth Resources Regulation now DEECA: ERR
DoT	(Victorian) Department of Transport
DTP	(Victorian) Department of Transport and Planning
DTP REC	(Victorian) Department of Transport and Planning – Resilience Emergency Coordination Branch
DPIPWE	(Tasmanian) Department of Primary Industries, Parks, Waters and Environment
EMBA	Environment that May be Affected
EMLO	(Beach) Emergency Management Liaison Officer
EMT	Emergency Management Team
EP	Environment Plan
EPA	Environmental Protection Authority

Based on template: AUS 1000 IMT TMP 14376462_Revision 3_Issued for Use _06/03/2019_LE-SystemsInfo-Information Mgt.

Abbreviation	Definition
ERP	Emergency Response Plan
ERT	Emergency Response Team
ESD	Emergency Shut Down
HSE	Health, Safety, and Environment
IMT	Incident Management Team (Used at Beach for Source Control IMT)
IMO	International Maritime Organisation accreditation
JSCC	Joint Strategic Coordination Committee
LOWC	Loss of Well Control
MD	Managing Director
National Plan	National Plan for Maritime Environmental Emergencies
NEBA	Net Environmental Benefit Analysis
NRET	Natural Resources and Environment Tasmania
NOPSEMA	National Offshore Petroleum Safety and Environmental Management Authority
NOPTA	National Offshore Petroleum Titles Administrator
NRC	National Response Centre
OIE	Offset Installation Equipment
OSMP	Operational & Scientific Monitoring Plan
OSMIP	Operational & Scientific Monitoring Implementation Plan
OSRL	Oil Spill Response Limited
OSTM	Oil Spill Trajectory Model
OWR	Oiled Wildlife Response
POLREP	Marine Pollution Report
SEMP	State Emergency Management Plan
SCCP	Source Control Contingency Plan
SCIMT	Source Control Incident Management Team
SCME	State Controller Maritime Emergencies
SIRT	Subsea Incident Response Toolkit
SITREP	Marine Pollution Situation Report
SMPEP	Shipboard Marine Pollution Emergency Plan
SOPEP	Shipboard Oil Spill Pollution Emergency Plan
SSDI	Subsea Dispersant Injection

Abbreviation	Definition
TAEIV	Training and Assessment Certificate 4
TST	Telephone Support team
Victorian OSCP	Victoria SEMP Maritime Emergencies (non-Search and Rescue) SubPlan
VOC	Volatile Organic Compounds
WHAM	Wildlife Health and Marine
WOMP	Well Operations Management Plan

14 Document Information and History

Document Custodian group

Title	Name/s
DocCust-HSER-Environment	Tim Flowers, Phil Wemyss

Document Superseded

Rev	Date	Document Number	Document name
5	26/06/2019	3972816	Oil Pollution Emergency Response Plan – OPEP – Yolla-A Platform
6	31/01/2020	3973983	Otway Offshore Oil Pollution Emergency Plan (OPEP)

Document History

Rev	Date	Changes made in document	Reviewer/s	Consolidator	Approver
Α	15/05/2021	Yolla-A and Thylacine OPEPs merged	Frank Groen, Geoff Randall	Sam Payne	-
0	21/10/2021	Approved for use	-		Tim Flowers
1	11/04/2021	Submission to NOPSEMA	PW	AM	TF

Based on template: AUS 1000 IMT TMP 14376462_Revision 3_Issued for Use _06/03/2019_LE-SystemsInfo-Information Mgt.

(Current 27th January 2023)

A. 1. External Contacts

A. 1. 1 Regulatory Contacts

Regulator	Contact	Phone	E-Mail
AMSA	Rescue Coordination Centre	1800 641 792 (24/7)	rccaus@amsa.gov.au https://www.amsa.gov.au/about/contact-us
NOPSEMA	Emergency	1300 674 472	submissions@nopsema.gov.au
NOPTA	Titles		resources@nopta.gov.au
DCCEEW	General	1800 803 772	
Director of National Parks	Marine Compliance Duty Officer	0419 293 465 (24/7)	
Tas EPA	General	1300 372 842 (24/7)	contact@epa.vic.gov.au
	Environment Protection Authority	1800 005 171 (24/7)	incidentresponse@epa.tas.gov.au
	Whale Hotline	0427 942 537	
Tas NRET	Wildlife incidents	6165 4305	
Vic DTP	Operational Duty Officer	1800961 311 (24/7)	operational.response@transport.vic.gov.au
Vic DEECA	Vic Emergency Hotline	1800 226 226	
	Customer Service Centre	136 186	
Vic DEECA ERR	Duty Officer	0419 587 010 (24/7)	ERRChiefInspector@ecodev.vic.gov.au
Vic Port of Portland	Duty Officer	(03) 5525 0999	
Vic Gippsland Ports	Duty Officer	(03) 5150 0500	

A. 1. 2 Responder Contacts

Responder	Function	Contact	Phone	E-Mail
AMOSC	Spill Response - all	Duty Officer	0438 379 328 (24/7)	
AMSA	Spill Response - vessel	Duty Officer	1800 641 792 (24/7)	rccaus@amsa.gov.au
Adagold Aviation Pty Ltd	Fixed-wing aviation support		1800 767 747	
Babcock	Fixed-wing & helicopter support		0438 237 242	
Boots and Coots	Well Control Specialist	Level 27, 140 St. Georges	Perth:	
(Halliburton)		Terrace	+61 8 9455 8300 or	
(Australia, New		Perth WA 6000	24/7:	
Zealand, Papua New Guinea,		Australia	+1-281-931-8884 or	
Timor Leste)			1-800-BLOWOUT	
Wild Well Control	Well Control Specialist	General Manager – Asia	(03) 5143 2225	
		Pacific	+61 428 514 012	
Cudd Well Control	Well Control Specialist	Headquarters:	T: +1 713.849.2769	cwcinfo@cudd.com
(Houston)		Cudd Well Control		
		2828 Technology Forest Blvd.		
		The Woodlands, TX 77381		

A. 1. 3 Consultant Contact

Consultant	Service	Contact	Phone	E-Mail
RPS	OSMP Implementation	Level 3/500 Hay St, Subiaco WA 6008	(08) 9211 1111	

A. 2. Internal Beach Contacts

A. 2. 1 Internal Beach Contacts

Contact / Function	Phone	E-Mail
National Response Centre (NRC)	(03) 9411 2147	
Vic GM Operations	0436 645 483	
BassGas Production Manager	0419 890 559	
Otway Production Manager	0476 828 914	
EMT Leader	(03) 9411 2147 (via the NRC)	
Wells Emergency Team Leader	(03) 9411 2147 (via the NRC)	
Crisis, Emergency and Security Advisor	0447 718 481	ces@beachenergy.com.au

A. 3. Emergency Management Team Role Checklists for Oil Pollution Event

Role	Res	sponsibility
EMT Leader		Recognise and maintain response priorities (People, Environment, Assets, Reputation and Livelihood)
		Provide strategic direction and leadership to the whole EMT – this will include the OP IMT, the SCIMT and the SC IMT.
		Determine structure of response team, discuss with OP IMT Leader, and activate EMT/OP IMT
		Develop and implement a coordinated range of support initiatives across the activated teams (SCIMT/SC IMT and OP IMT) to resolve the event, including being the conduit of information to the CMT Leader; and
		Communicate the format in which discussions will occur (e.g. utilising Team Process' or regular timing schedule for updates)
		Decide on communications method with CMT Leader (via EMT Leader or Deputy)
	Act	ivate/Update/Initial actions
		Activate the OSMP/OPEP (possibly, in consultation with EMT Environment)
		Government and corporate communications
		Chair team meetings / briefing / debrief sessions – set and review response objectives
		Carry out incident assessment and escalation potential analysis:
		Are all people accounted for and safe?
		Is the sources isolated?
		What is the current size of the spill?
		 What is it? (product name and properties)
		 Where is it? (GPS reference, distance and bearing from, place name)
		How big is it? (Volume, area)
		Where is it going? (Current forecast, weather, and tide)
		When will it get there?
		What is in the way? (Prioritise protection)
		 What is happening to it? (Weathering)
		How could it escalate?
		Roles and responsibilities:
	_	Statutory agency
		Combat agency
		Notifications:
	_	
		reports
		■ Crisis Management Team
		• Key Stakeholders
		Assess and declare the event level– consult with CMT to carry out organisational as required (through CMT Communications)
		Discuss with CMT Leader requirement for additional SMEs to be brought into the EMT (or specialist teams) or into the CMT
	_	Escalate / de-escalate event as appropriate and carry out associated activations / notifications
	Ц	
	ш	Establish / review team objectives
	Issu	
		Recognise and maintain response priorities (People, Environment, Assets, Reputation and Livelihood)
		and ensure response teams are doing the same
		Response strategy development / review and execution – refer to specific EMP Appendices for response and communications guidance, information, contingency plans and SOPs
	Ш	Identify other emergency or crisis management plans that are endorsed by regulators for the impacted
		asset and what thresholds these plans have regarding activation of and coordination with additional teams
		Alignment / consistency of EMT members' actions and activities – manage response continuity
		Align EMT actions and response with those of other activated response teams (e.g. ERT / CMT) Communications strategy and requirements (with relevant EMT members)
		

Role R	esponsibility
	Industry wide considerations (including notifications – joint response obligations)
	Industry / NOPSEMA communication obligations
	Impact minimisation – contain event and begin recovery
	Regulatory notification requirements (e.g. ESV, NOPSEMA etc) within timelines as defined in licenses
St	akeholders
	Contribute to stakeholder identification and prioritisation
	Customers – review / assess ongoing impact to customers (liaise with EMT Logistics or Commercial))
	Consider stakeholder needs and expectations – e.g. regulators, government agencies, emergency
	services, community groups, employees, media outlets, customers, retailers
	Other industry participants and communications / notification groups – as per Emergency Communications Protocol (if applicable)
	· ·
	obligations)
	Industry meetings – attend meetings / arrange representation, contribute on behalf of Beach
	Regulators (e.g. ESV, NOPSEMA, UTR etc) – advise regulators of operating constraints (e.g. reduced
	pipeline operating pressures)
	EMT CMT Leader – provide SITREP / briefing as event changes and following EMT meetings
	tions
	support team function
Ц	Activate support teams as necessary to assist the response (including subject matter experts, system technical / supply advisers, communications specialists)
	Establish team meeting / briefing schedule (including frequency and timing) – with EMT Planning
	Provide regular updates to CMT
	Identify and apply appropriate plans, procedures and work instructions
	Refer any media interest to EMT Communications
	Consider shift handover for extended responses – including for support staff / teams
	Log of events – maintain and record your decisions, actions, updates and contacts
Co	oncluding Actions
	, ,
	Ensure all relevant strategy specific termination criteria have been met in agreement with Control
_	Agency
	g
	the state of the s
_	manage consistency and coordination of actions
Ц	Authorise and participate in the post-event investigations (by Legal representative) – assign actions, track and monitor progress and completion status
	· ·

EMT Deputy	Act as 2IC of the EMT, and carry out tasks as requested by EMT Leader
	Provide advice on overall management of EMT, including H&S and HR aspects
	Act as conduit of information to the CMT, for update briefings and direct liaise with Finance
	Decide on communications method with CMT Leader and CMT Finance and if required, HR
	Recognise and maintain response priorities (People, Environment, Assets, Reputation and Livelihood) and ensure response teams are doing the same
	Response strategy development / review and execution – refer to specific EMP Appendices for response and communications guidance, information, contingency plans and SOPs
	Identify other emergency or crisis management plans that are endorsed by regulators for the impacted asset and what thresholds these plans have regarding activation of and coordination with additional teams
	☐ Alignment / consistency of EMT members' actions and activities – manage response continuity
	Align EMT actions and response with those of other activated response teams (e.g. ERT / CMT)
	Communications strategy and requirements (with relevant CMT members)
	Stakeholders
	Contribute to stakeholder identification and prioritisation
	Customers – review / assess ongoing impact to customers (liaise with EMT Logistics or a commercial representative for advice)
	Consider stakeholder needs and expectations – e.g. regulators, government agencies, emergency services, community groups, employees, media outlets, customers, retailers
	Other industry participants and communications / notification groups – as per Emergency Communications Protocol (if applicable)
	Industry partners – e.g. retail companies, contractors (per industry practices and contractual obligations)
	Commercial – Liaise with commercial members for updates on operating production commitments
	☐ Brief CMT Leader – provide SITREP / briefing as event changes and following EMT meetings
	Actions
	During any absences of EMT Leader from the Emergency Management Room, assume management functions to support ongoing team functions
	Guide and advise EMT members on response requirements, identify and allocate tasks
	Consider shift handover for extended responses – including for support staff / teams
	Log of events – maintain and record your decisions, actions, updates and contacts
	Concluding Actions
	Provide all log sheets and written records / correspondence to EMT Planning

EMT Planning		This position is help by an IMO2 qualified EMT Member
		Provides support to the EMT Leader in delivering timely integrated crisis management actions
		May serve as a sounding board for the EMT Leader
		Will assist the EMT Leader in developing the objectives in the first hour of notification of an event;
		EMT Planning will manage the EM Room and team members within it. This includes moderating discussions and adherence to the rules of the room leading the 'Team Process'
		EMT Planning is the 2IC of the EMT and is the conduit of information from the Leader to the Information Coordinator and Scribe. EMT Planning will act as Leader when the EMT Leader steps out or is unavailable.
	Act	ivate/Update
		Upon activation, attend the EMT as directed – obtain event briefing from EMT Leader
		Create and distribute POLREP within first 60 minutes of notification
		Commence a personal event log
		Determine level of response and staffing requirements – in consultation with EMT Leader
		Establish Emergency Management Room and notify EMT members of its location – verify that all equipment is present and functioning correctly (with EMT Information Coordinator)
		Advise EMT Leader of status of team members (available / unavailable / arrived / en-route)
		Confirm ERT / CMT contact information, distribute Emergency Management Room (EMR) / EMT contact information
		Consider the need to appoint separate role holders for the EMT Planning and Information Coordinator roles (with EMT Leader)
	Act	ivation
	<u>_</u>	Assist EMT Leader to chair meetings / briefing sessions
	_	Contribute to overall event assessment based on current information
		Prompt EMT Leader to establish / review team objectives
	_	Advise EMT members on EMT process, their roles, responsibilities and any outstanding actions / commitments and ensure induction for new/incoming members
	_	Prepare SITREP (coordinate with Information Coordinators) – distribute to activated response team/s
		Initiate personal log of events
		ise 1:
		Recognise and maintain response priorities (People, Environment, Assets, Reputation and Livelihood)
		Obtain and collate IAP documentation
		Identify immediate priority areas for protection
		Draft IAP, recording response:
		Alli
		Objectives
		Response strategies
		103/5
		 Resourcing Present IAP to EMT Leader for approval and distribute
		Conduct NEBA
		Conduct Trajectory (ADIOS)
	ā	Security and integrity of EMR and safety of EMT members – authorised entry for the EMR
	_	Administrative and logistical support required by the EMT (deploy support groups)
	ā	Monitor and manage effectiveness, morale and fatigue levels of the EMT
	ā	Extended operation – assist EMT Leader with EMT member shift changes, manage to minimise impact
	_	on response continuity and fatigue of team members
		Resourcing – identify and provide support resources to assist the EMT to function (e.g. facilities,
		administrative and logistical, current and future needs, establish a SAP work centre cost code for time
		writing purposes)
		ase 2:
		Information Review
		Planning Preparations
		Response Strategies
		Supporting Plans

□ □ Ong	 Health and Safety Waste Management Oiled Wildlife Response Further develop IAP Implement response strategies poing Actions
	Manage information flow and ensure information remains up-to-date Obtain regular updates from Operations, Logistics and CMT Finance, Information Coordinator and Scribe Report Key outcomes to the EMT Leader Monitor / manage the EMT membership (e.g. monitor fatigue and effectiveness, source alternates) Assist EMT Leader with EMT briefing schedule (preparation, execution, timing) Monitor team log – ensure that key event information is recorded (e.g. decisions, actions, updates and contacts) and confirm this is undertaken by the EMT Information Coordinators when activated
_ 	Consider shift handover for extended responses – including for support personnel Log of events – maintain and record your decisions, actions, updates and contacts cluding Actions Identify End Point Criteria Notify all staff Ensure completion of duties Identify and complete all outstanding actions and obligations Assist EMT Leader to coordinate / chair EMT debriefing and implement an EMT stand down plan Issue a notification to the business regarding stand down of the EMT Collect and collate log sheets written records / correspondence from all EMT members – compile a comprehensive master event log and provide to CMT Legal Review post-event reports and identify areas for improvement (with EMT Leader) – assign actions and
	track their progress and completion Review Emergency Management Plan and identify updates

EMT Information		The Information Coordinator is responsible for ensuring accurate and appropriate collection and
Coordinator		recording of information
	_	The Information Coordination is responsible advising the EMT Scribe, as required, regarding room set up and populating the display charts
	Acti	ivate/Update
		Upon activation, attend the EMT as directed – report to EMT Planning for briefing and requirements
		Assist EMT Planning with EM Room setup – confirm all equipment is present and functioning
		Prepare recording devices for use e.g. whiteboards, laptops etc.
		Compile an initial Situation Report, collating all the key event information and data – provide to the EMT Leader for review and distribution
		On instruction from the EMT Planning, assist in initiating a team log of events – consult EMT members as necessary for clarification and details of response actions undertaken so far
		Maintain a record of the status on the Status Board as directed by the EMT Leader
		Record / document EMT briefing meetings – record decisions, actions and outcomes
		Update event records immediately following EMT briefings
		Assist EMT Planning with preparation of event SITREPs
	Issu	ies
		Record / document EMT issues
	_	Information updates / current event statistics and data – gather, compile and provide to the EMT Leader
		Key event information – identify required information categories with EMT Leader (e.g. geographical
	Ctal	area affected, number of customers impacted, resources deployed, response / recovery duration) keholders
	J □	Record stakeholder identification, prioritisation and notifications
	$\overline{\Box}$	EMT Leader – provide information and statistics on the size and scale of the event, assist with their
	_	distribution to internal stakeholders
	Acti	ions
		Maintain an accurate and chronological team log / record of events
		Your recording function is critical – DO NOT get involved in any other activities
		Record actions / tasks assigned to EMT members and track their status – inform EMT members of overdue tasks / unfulfilled commitments
		Notify EMT Planning if you are having trouble maintaining event records (e.g. unsure of what to
	_	record, volume of information is too great, too many discussions occurring simultaneously)
		Request additional Information Coordinators as required – assign tasks and responsibilities
		Clarify any confusion of events / actions as soon as apparent
		Prepare and populate an information template to capture key event information
	ш	Display and maintain information hardcopies in EMR (e.g. media releases, contact lists, event details – maps, details of event scene)
	Acti	ions
		Be prepared to compile and distribute minutes / status summaries during the event as required – liaise
		with EMT Planning for assistance
		Maintain a record of EMT members assigned to team roles / present in the EM Room
		Consider shift handover for extended responses – including for support personnel
		Log of Events – maintain / record TEAM decisions, actions and contacts
	Con	icluding Actions
		Enter any outstanding information into recording logs / devices
		Identify and complete any outstanding actions and obligations
		Participate in event debriefs as necessary – act as recording secretary
	Ц	Assist EMT Planning to collect and consolidate log sheets and written records / correspondence into a
		master event log

EMT Scribe		The Scribe is responsible for commencing the event on EMQNet and ongoing updating of stakeholders and tasks
		The Scribe is responsible for populating the display charts, under the direction of the Information Coordinator
		The Scribe is responsible for maintaining the visual display of EMT and CMT members phone numbers, and the start and finish time of CMT Members (for fatigue management)
		Continuous management and updating of EMQNet, preparation of SITREPs as requested
		Maintains a record of the event and the activities of the EMT for reference during the event and
		following return to BAU
		Record of all stakeholder notification and engagement required
		Records all financial commitments, costs for informing the CMT Finance of costs (expended and anticipated).
	Act	ivate/Update/Initial Actions
		Upon activation, attend the EMT as directed – report to Information Coordinator for briefing and
		requirements
	ш	Assist EMT Information Coordinator with Emergency Management room setup – confirm all equipment
		is present and functioning
	_	Prepare recording devices for use e.g. whiteboards, laptops etc.
	_	Compile an initial Situation Report collating all the key event information and data – provide to the EMT information Coordinator for review and distribution
		On instruction from the EMT Planning, assist in initiating a team log of events— consult EMT members
		as necessary for clarification and details of response actions undertaken so far
		Maintain a record of the status on the Status Board as directed by the EMT Information Coordinator Record / document EMT briefing meetings – record decisions, actions and outcomes
	ō	Update event records immediately following EMT briefings
	ā	Assist EMT Information Coordinator with preparation of event SITREPs
		ise 1
		Information updates / current event statistics and data – gather, compile and provide to the Leader
		Key event information – identify required information categories with EMT Leader (e.g. geographical
		area affected, number of customers impacted, resources deployed, response / recovery duration)
	_	se 2:
		Maintain an accurate and chronological team log / record of events
		Your recording function is critical – DO NOT get involved in any other activities
	Ц	Record actions / tasks assigned to EMT members and track their status – inform EMT members of overdue tasks / unfulfilled commitments
		Notify EMT Planning if you are having trouble maintaining event records (e.g. unsure of what to
	_	record, volume of information is too great, too many discussions occurring simultaneously)
		Request additional Information Coordinators as required – assign tasks and responsibilities
		Clarify any confusion of events / actions as soon as apparent
		Prepare and populate an information templates to capture key event information
		Display and maintain information hardcopies in EMR (e.g. media releases, contact lists, event details –
		maps, details of event scene) Be prepared to compile and distribute minutes / status summaries during the event as required – liaise
	_	with EMT Planning for assistance
		Maintain a record of EMT members assigned to team roles / present in the EMR
		Consider shift handover for extended responses – including for support personnel
		Log of Events – maintain / record TEAM decisions, actions and contacts
	_	ncluding Actions
		Enter any outstanding information into recording logs / devices
		Identify and complete any outstanding actions and obligations
		Participate in event debriefs as necessary – act as recording secretary
	ш	Assist EMT Planning to collect and consolidate log sheets and written records / correspondence into a

EMT Community Relations	EMT Community Relations will most likely go on to be part of the Crisis Communication Team (CxT), but will remain the conduit of information between the EMT and the CxT (in the CMT);
	Activate/Update
	Contribute to overall event assessment based on current information
	Provide input to a review of the severity classification
	 Review response outcomes against external communications and community management objectives Advise the EMT on likely / expected reputational and community perspectives, interest and reactions Establish contact with any other activated external communications or community teams / representatives within Beach (including CxT) – agree on standard event communication protocols
	☐ Initiate personal log of events
	Confirm the EMT Leader communications needs and expectations
	Identify any response-related communications already undertaken or received
	Refer to Crisis Communications Plan (If applicable) (Attachment 1 of CMP)
	Issues
	Recognise and maintain response priorities (People, Environment, Assets, Reputation and Livelihood)
	Communication priorities (establish in consultation with CxT Leader)
	Media / reputation exposures – communicate to the EMT any immediate, emerging and ongoing communications issues, interest and activity (e.g. traditional and social media, NGOs, other stakeholders)
	External scrutiny – monitor external (e.g. media) awareness / reporting of event
	☐ Spokesperson considerations – Identify need early and discuss with CxT/CMT Communications
	Media attendance – arrange through any media attending event scene / Beach locations (including security, segregation from response, response to information requests, communication of key messages)
	Influential / aggressive media or community stakeholders – with CxT/CMT Communications, formulate specific response strategies, prepare spokesperson
	External contact – manage filtering, prioritisation and re-direction of incoming event related calls (e.g. media, next of kin, community) including resource requirements, information needs (e.g. approved / key messages)
	Call centre / switchboard, IVR messaging, SMS, websites – with CxT/CMT Communications, identify resource requirements, actions, information needs (including currency and accuracy of scripts / information)
	Stakeholders
	Identify key media, government and community contacts and develop briefing schedule / management strategy –assign responsibilities to individual CxT members
	Prompt direction from CxT/CMT Communications, Inform / notify relevant media, community groups and external agencies
	Provide updates on external and community related issues and actions/support, utilise for implementation of communications and media strategies at the event scene
	Actions
	Activate support personnel / groups and media / communication strategies as necessary – brief activated teams
	Consider stakeholder feedback during response strategy development, advise EMT on stakeholder perspectives, interest and reactions
	Develop media and community plans and materials and manage its distribution
	 Coordinate prompt development, review and approval of communications material (e.g. event information, community / public safety information etc) – with EMT Emergency Manager, Legal, Commercial
	Develop key messages and materials for media and community – maintain consistency between messages from Communications and with other activated teams (e.g. ERT, CMT)
	☐ Maintain EMT awareness and understanding of key messages
	Establish, maintain and distribute disclosure standards and communications protocols – clearly communicate which information is confidential and which may be released
	Prompt EMT members to maintain records of all stakeholder interactions
	Keep a communications log of all event related calls made / received
	Undertake notification and management of assigned stakeholders

	Consider shift handover for extended responses – including for support personnel
	Log of events – maintain and record your decisions, actions, updates and contacts
Con	ncluding Actions
	Advise EMT leader on the timing and reputational and community implications of stand down timing
	Identify and complete all outstanding actions and obligations
	Participate in event debriefs as necessary (including with CMT is required)
	Provide all log sheets and written records / correspondence to EMT Planning (including communications logs)
	Consider on-going media and community attention – develop suitable management strategies
	Confirm that all relevant stakeholders are notified of the event conclusion
	Review effectiveness of the CxP and identify areas for improvement Upon activation, attend or advise
	the EMT as directed – obtain event briefing from EMT Leader and assist (as requested) with
	classification on the Event Classification Matrix

EMT Logistics	Coordination of resources required to the affected site as well as required within the EMT.
	Activate/Update/Initial Actions
	☐ Upon activation, attend or advise the EMT as directed – obtain event briefing from EMT Leader ☐ Initiate personal log of events
	Initiate personal log of eventsConsider setting up a process to track, manage and collect costs and how to report to CMT Finance
	Provide an event update to the EMT on response resourcing (e.g. the availability of support services,
	equipment and materials and the status of outstanding resources requests)
	Ensure implementation of Procurement Strategy
	Ensure implementation of Staging Area Strategy
	Ensure implementation of Communications Strategy (working with CMT Communications)
	Ensure implementation of Medical Strategy (working with EMT H&S and Source Control IMT)
	If required, build support to include Procurement Coordinator, Staging Area Coordinator,
	Communications Coordinator and Medical Coordinator
	Initial Response
	Recognise and maintain response priorities (People, Environment, Assets, Reputation and Livelihood)
	Establish spill/pollution response equipment list for the required area(s) and place on standby or mobilise as required, including:
	Dispersant (Boat/Air)
	Oil Spill Response Equipment
	■ Transport
	Accommodation/Food
	■ PPE
	■ Waste Management Gear
	Vessels
	■ Crane
	Personnel
	Lay Down Area
	Establish other agencies and authorities available for support
	☐ Organise air/vessels/locals to monitor and evaluate
	EMT response resource requirements – manage supply and deployment to site (in liaison with EMT Operations and ERT Resource Management)
	Response funding – activate management processes (e.g. fund tracking / transfer procedures)
	Resource usage, prioritisation and estimation of (and resource allocation to) future service and support requirements – develop a resource plan for the event
	Staging areas for coordination of operational dispatch and relief of resources
	Specialist response needs – source specialist personnel, services and equipment (manage ongoing
	resourcing) – liaise with EMT Operations for requirements
	Contractual requirements and implications related to emergency utilisation of contract staff currently allocated to undertaking scheduled / planned works
	Ongoing Response
	Activate support personnel / group as necessary – brief and allocate tasks
	Identify service and support requirements for planning operations
	Mobilise spill response gear as required
	Update team on ETA of resources
	Request support from other agencies/authorities such as:
	Fire Police
	Tonce
	SES Council
	Council Labour Hire
	Edbour Tire
	Tota and Harboars
	community croups
	Local CompaniesRefer any media interest to EMT Communications
	Consider shift handover for extended responses – including for support personnel
	= consider sinit handover for extended responses including for support personner

	Log of events – maintain and record your decisions, actions, updates and contacts
Cone	cluding Actions
	Identify and complete all outstanding actions and obligations
	Participate in event debriefs as necessary
	Collect and collate records of all procurements relating to the event – produce a comprehensive record of ordering, delivery and invoicing of supplies and services for accounts processing
	Confirm payment of all external / third party suppliers, close all response-related purchase orders
	Formulate and manage implementation of an event demobilisation plan for response resources (liaise with ERT Logistics and EMT Operations)
	Ensure clean up and repair or assets if required
	Provide all log sheets and written records / correspondence to EMT Planning

Based on template: AUS 1000 IMT TMP 14376462_Revision 3_Issued for Use _06/03/2019_LE-SystemsInfo-Information Mgt.

EMT Health & Safety		The Health and Safety Response functions ensures that the resolution activities are in accordance with
	_	Beach's HSE directives and meet all the regulatory requirements.
		The HSE function will work closely with the CMT HSE & Risk representative.
	_	ivate/Update
	ч	Upon activation, attend or advise the EMT as directed – obtain event briefing from EMT Leader and assist with set up as and notifications as required
		Initiate personal log of events
		Review any safety or environment related response, activity or contacts made prior to your arrival Contribute to overall event assessment based on current information
	_	Provide input to a review of the event classification
		Brief EMT on those people injured or at risk, as well as any environmental activities and issues
	Issu	
		Recognise and maintain response priorities (People, Environment, Assets, Reputation and Livelihood)
		Status of people injured or at risk – source from affected site and update EMT (including head count,
		casualty numbers, locations and status), provide to EMT Operations
		Liability – identify any deviation between safety and environment procedural / policy requirements and any actions leading up to and during the event / response
		Common faults – identify any elements of the event that may impact other Beach assets (e.g. through
		use of similar equipment / processes or operating conditions / environments)
	Stal	keholders
		Contribute to stakeholder identification and prioritisation
		Regulatory reporting – verify that appropriate HSE regulatory bodies have been contacted – including
	_	state Safe Work regulators
		ERT HSE – assist the affected ERT(s) with health and safety management at the scene
		Liaise with CMT Legal – discuss legal privilege requirements and impacts on response and investigations
		ions
		Facilitate H&S risk assessments to inform development of IAPs
		Activate support personnel / group as necessary – brief and allocate tasks
		Assist and advise the EMT in development of an appropriate response strategy
		Provide the EMT with relevant company records or data (e.g. safety and environment policy records, training records, qualifications of affected personnel, company HSE statistics)
		Provide EMT with specialist H&S advice and support relevant to the response (including critical issues)
		Document injury / fatality details and advise EMT on legislative reporting
		Undertake notification and management of assigned stakeholders
		Refer any media interest to EMT Communications
		Consider shift handover for extended responses – including for support personnel
		Log of events – maintain and record your decisions, actions, updates and contacts
	Con	ncluding Actions
		Identify and complete all outstanding actions and obligations
		Participate in event debriefs as necessary
		Provide all log sheets and written records / correspondence to EMT Planning
		Assist EMT Human Resources to organise counselling for affected personnel and monitor attendance
		Assist in final reporting to safety regulators – verify that requirements have been met
		Monitor any long-term health, environment or ecological effects related to the event or the response

MT Environment A	ctivate/Update
	Consult with EMT Leader on activating the OSMP/OPEP
	Establish protection priorities and objectives in collaboration and agreement with Control Agency
	Develop Operational NEBA in collaboration and agreement with Control Agency
	Develop strategy specific incident action plans (IAPs) (excluding well control) in collaboration and agreement with Control Agency
	Feedback into the EMT about notifications and reporting requirements
	Monitor and evaluate – plane for visibility (AMOSC will supply trained aerial observer)
	Ongoing modelling (trajectory) APASA
	Work with EMT Logistics to deploy satellite tracking buoy
	GIS person is pulled in as part of the team, to provide mapping and visibility
	Implement Operational and Scientific Monitoring Plan (OSMP)
	Feedback monitoring and evaluation into the Team Meeting and Operational Planning Cycle Community information – work with EMT Communication for community liaison and stakeholder
	tracking.
İs	sues
	Recognise and maintain response priorities (People, Environment, Assets, Reputation and Livelihood)
S	takeholders
	Contribute to stakeholder identification and prioritisation
	Regulatory reporting – verify that appropriate HSE regulatory bodies have been contacted – including state Environmental protection Agencies
А	ctions
	For any spill or release verify that appropriate surveillance and tracking is in place
	Consider the requirement to monitor possible environmental and ecological effects of any release
	If relevant, provide a profile of areas likely to be affected by any toxic release (produce maps if possible) – assist activated ERT(s) to prioritise areas for protection / special consideration
	Undertake actions as per any pre-prepared Environmental Plan or Oil Pollution Response Plans
	Provide the EMT with relevant environmental contaminants registers for affected systems (e.g. PFOS/PFAS)
	Consider shift handover for extended responses – including for support personnel
	Log of events – maintain and record your decisions, actions, updates and contacts
c	oncluding Actions
	Identify and complete all outstanding actions and obligations
	Participate in event debriefs as necessary
	Provide all log sheets and written records / correspondence to EMT Planning
	Assist in final reporting to environmental regulators – verify that requirements have been met Monitor any long term environment or ecological effects related to the event or the response

	Thi	s role is held by an IMO2 qualified EMT Member
	Key	Interfaces
		EMT HSE: Provide updates, advise on HSE issues
		The Department of Transport and Planning (DTP) is Victoria's State Government transport system coordinator. Under the Emergency Management Act (EMA) 2013, DoT is the control agency for marine pollution Oil Pollutions in Victorian coastal waters up to three nautical miles.
		NOPSEMA: According to the EMA 2013, the National Offshore Petroleum Safety and Environmental Management Authority (NOPSEMA) is the Statutory Agency for oil related spills greater than three nautical miles from the Victorian shoreline, While NOPSEMA maintains regulatory oversight of offshore petroleum incidents, offshore petroleum titleholders are required to control the response
		activities AMOSC: The oil industry established The Australian Marine Oil Pollution Centre (AMOSC) as a not-for-profit subsidiary company of the Australian Institute of Petroleum (AIP). To respond to oil related
		incidents
	_	ivate/Update
		Upon activation, attend or advise the EMT as directed – obtain event briefing from EMT Leader and assist (as requested) with event classification per the Event Classification Matrix
	_	Initiate personal log of events
		Review any safety or environment related response, activity or contacts made prior to your arrival Provide assessment of the stakeholders that require notification
		Gain approval EMT Leader to notify appropriate stakeholders
		Ensure AMOSC is notified and deployed
	Issu	ies
		Coordinate Beach Energy and Emergency Services response for injured via the appropriate control agency
Emergency		Check legal position of notifications and messaging and gain approval to proceed
Management Liaison		Ensure the internal stakeholders are notified of the incident and the notification requirements of
Officer		control agencies
	Stal	keholders
		Prioritize safety of the public and employees
		Confirm liaison point of control agency under the EMA 2013
		Confirm liaison point for AMOSC
		Set regular teleconferences and agendas
		Set location of meetings in control agency wishes to meet in person
		Appoint a scribe to note take and update the EMT after all meeting
		Receive sitreps from the EMT via EMQNet or dial in to update briefs
		ions
		Regularly update EMT on control agency and AMOSC coordination
	_	Maintain meeting minutes and actions in the form of a sitrep which is shared amongst the EMT,
		control agency and AMOSC
		Refer any media interest to EMT Leader (to enable immediate referral to EMT)
		Consider shift handover for extended responses (greater than 8 hours)—including support personnel such as a scribe
	ū	Log of events – maintain and record your decisions, actions, updates and contacts
	_	ncluding actions
		Identify and complete all outstanding actions and obligations
		Participate in event debrief/s as necessary
		Provide all log sheets and written records / correspondence to EMT Information Coordinator
		Assist EMT Human Resources to organise counselling for affected personnel and monitor attendance
		Assist in final reporting to safety and environment regulators – verify that requirements have been met
		Monitor any long-term health, environment or ecological effects related to the event or the response

EMT Operations		This function may be the conduit of information from the site/field, as directed by the EMT Leader.
		This function may activate as specialist teams but maintain the requirement to be part of the 'Team
		Process' and provide a representative to the EMT
		Monitor rosters and resources of the affected site during a declared event until the EMT Planning role
		is activated. Communicate with the affected ERT Incident Manager or Site Controller and assist with
		coordination of all activities undertaken directly to resolve an event. This includes oversight and
		application of company resources to the response and at the scene in support of the EMT response
		strategy. Provide technical advice on the affected system/assets that may involve alternate response
		strategies and overall assessment of impacts that the event and any planned response may have on
		production.
		ivate/Update/Initial Actions
		First Strike Response
		Report to EMT Room
		Initiate personal log of events
		Provide event updates to the EMT, including current situation, response progress, emergent risks
	ш	Contribute to overall event assessment based on current information
		Provide input to a review of the event classification
		Actual operational outcomes Vs EMT response priorities / actions / objectives
		Ensure implementation of Marine Strategy
		Ensure implementation of Shoreline Strategy
		Ensure implementation of Waste Management Strategy
		Coordinate aerial operation
		Built Operations Group as required, with Marine Coordinator, Shoreline Coordinator, Waste
		Management Coordinator and possibly with Aviation Coordinator and Wildlife Coordinator)
	Pha	ase 1:
	ш	Recognise and maintain response priorities (People, Environment, Assets, Reputation and Livelihood)
		Attend first and subsequent EMT meetings
		Report on immediate response actions taken and outcomes including current status
		Ensure all field staff are briefed using SMEACS format
		Arial Surveillance Arrange with logistics for either a fixed wing aircraft or helicopter (as required)
		Have an aircraft perform Ariel Surveillance with an observer
		If aircraft is required for dispersant spraying, a separate aircraft will need to be sources – task logistics
		ase 2:
		Obtain regular updates from personnel within the Operations group (if any)
		Oversee completion of tasks
		Report key outcomes reported to the EMT Leader
		Consider shift handover for extended responses – including for support personnel
		Log of events – maintain and record your decisions, actions, updates and contacts
	Cor	ncluding Actions
		When notified by EMT Leader of termination of response, inform all (if any) Operations staff
		Identify and complete all outstanding actions and obligations
		Participate in event debriefs as necessary
		Contribute to implementation of the event demobilisation plan (with EMT Logistics)
		Provide all log sheets and written records / correspondence to EMT Planning

Appendix B Spill Equipment and Resources

(Current 27th January 2023)

B. 1. Source Control Equipment - Well Control

A detailed description of available source control equipment and resources including deployment timeframes is detailed within the Beach Offshore Source Control Contingency Plan (SCCP) and well-specific relief well plans. A summary of these resources is provided below.

B. 1. 1 Well Control Specialists

Access to a range of source control equipment including equipment and personnel is available through 3rd party contracts with:

- Boots and Coots (Halliburton): https://www.halliburton.com/
- Cudd Well Control: http://www.cuddwellcontrol.com/
- Wild Well Control: https://www.wildwell.com/

Contact details for these well control specialists are provided in Appendix A.

B. 1. 2 MODU

The Otway and Bass Fields are considered remote locations and therefore likely to have an impact on the time taken for a suitable rig to be mobilised to the relief well location. This timeframe has been built into the Oil Pollution Modelling. Rig broker reports are used to monitor the rig market on a monthly basis and if required, assist in sourcing and contracting a suitable MODU. The rig broker can be contracted to identify and contract a suitably specified rig (including Australian Safety Case status) within 14 days. Note, a MODU mobilised from the NW Shelf or Singapore is likely to take 35 days. These periods have been factored into the relief well schedule within the well-specific relief well plans.

MODU selection for relief well drilling will be based on the following:

- Rating of well control equipment: Rigs considered shall have equipment rated to at least 10,000psi to perform the required well kill and pumping capacity to meet the well kill requirements.
- Water depth: Rig being considered for relief well drilling must be rated for the water depth of 60m-105m
- Seabed conditions.

B. 1. 3 Casing and Consumables

A detailed description of casing and consumable requirements based upon relief well design is detailed within the well-specific relief well plans.

B. 2. Maintenance Vessels & Vessels of Opportunity

Beach has existing contracts in place to support its maritime requirements including vessels to support relief well drilling operations.

The contracts for the Otway and Bass Basins currently reside with a number of service provides that have undertaken the Beach Contracts and procurement process.

Over time vessels and operating companies change in the region. Beach has a procurement process, contractor management process and contracting management system that is implemented prior to engagement of vessels.

Any vessels used on Beach activities will carry a vessel SOPEP and Level 1 spill equipment on-board appropriate to the nature and scale of the vessel and vessel crew are fully trained and exercised in the application of the SOPEP.

Beach receives a monthly update of available vessels under an existing arrangement with a Vessel Broker. The availability and location of vessels capable of deploying the capping stack equipment, if suitable for the specific site, will be confirmed prior to spud of the wells.

Both operational and scientific monitoring program implementation requires vessel support, however these vessels do not need to meet the technical specifications of support vessel required for the MODU during relief well drilling operations, therefore alternate vessels can be used for these operations. Also, much of the monitoring program will likely be undertaken in near shore environments where larger vessels would be unsuitable.

B. 3. Fixed Wing Aviation Support

Beach may call upon fixed wing aircraft for aerial surveillance in the event of a Level 2 or Level 3 spill. The need for this service will be determined by the EMT Leader during the incident response and as per the OPEP Part 2 of this OPEP.

Beach has an existing contract with Babcock to supply fixed-wing aerial support. Additionally, Adagold Aviation Pty Ltd can act as an aviation broker and engage the most appropriate aircraft available.

Beach will supply the aviation provider with the relevant flight pattern and log sheet for the surveillance and any additional trained oil spill observers via arrangements with AMOSC.

B. 4. Helicopter Support

During an incident response, Beach may call upon helicopter services to undertake aerial surveillance assistance or transport personnel in an event of a Level 2 or 3 spill, with the requirement determined by the EMT Leader at the time of the incident.

Babcock are the current contractor for the provision of helicopter services for Beach's Otway offshore activities. At least one helicopter will be available for use by Beach during a spill response. A helicopter will be located at either Warrnambool or Tooradin.

When drilling projects are in progress there may also be other Babcock helicopters located at Warrnambool or Essendon. Beach and Babcock have a working arrangement for this service and tests the call out process as part of its emergency response test plan and schedule.

A typical total mobilisation and flight time from:

- Essendon to site is about 1hr 45min (minimum).
- Tooradin to site is about 1hr 30min hours.
- Warrnambool to site is about 50 min (20 min flight time).

Beach will supply the helicopter provider with the relevant flight pattern and log sheet for the surveillance and trained oil spill observers via arrangements with AMOSC.

B. 5. Oiled Wildlife Response

Under the National Plan, Maritime Emergencies Non-Search & Rescue (NSR) Plan and TasPlan, the response to oiled wildlife from a vessel spill where a government agency is the Control Agency is covered in terms of responsibilities and equipment.

In Victoria, DEECA is the lead agency for wildlife impacted by marine pollution. The response procedures are defined in the Wildlife Response Plan for Marine Pollution Emergencies. This plan is incorporated as part of State Maritime Emergencies (non-search and rescue) Plan where an oil spill has occurred.

The Tasmanian Oiled Wildlife Response Plan (WildPlan) is administered by the Wildlife Health and Marine (WHAM) of the Department of Natural Resources and Environment Tasmania (NRET) (formerly DPIPWE) and outlines priorities and procedures for the rescue and rehabilitation of oiled wildlife.

Oiled wildlife kits are available through AMOSC, the national plan and state agencies. DEECA has a number of first strike kits as well as arrangements in place for triage and rehabilitation of small, oiled seabirds. Wildlife rescue kits are held at various locations within Tasmania.

AMOSC also has wildlife equipment which can be mobilised directly by Beach in the event of a spill where there is a likelihood of oiled wildlife requiring treatment. However, it is noted that the remoteness and typical sea conditions of the Otway offshore area and the logistic constraints associated with finding and collecting oiled wildlife at sea, will limit the feasibility of an offshore wildlife response effort.

Advice will be sought from AMOSC and regulatory agencies to guide any decisions regarding mounting a wildlife response will be based on the risks posed by the spill and safety and feasibility of a response.

B. 6. Government Resources

B. 6. 1 Australian Maritime Safety Authority

The Australian Maritime Safety Authority (AMSA) administers the National Plan which requires each State and Territory to produce its own contingency plans to support the national plan. If a spill occurs in Victorian or Tasmanian state waters the Maritime Emergencies (NSR) Plan or TasPlan is activated. If the spill is beyond the resources of the state agencies, then the additional resources can be sourced through agreements in the National plan for a marine pollution response.

B. 6. 2 Victorian Department of Transport and Planning (DTP) Resilience and Emergency Coordination Branch

In the event of a diesel spill from a supply vessel near shore, the equipment within the respective port region will be utilised as per the Maritime Emergencies (NSR) Plan through Vic DTP Resilience and Emergency Coordination Branch (REC).

In an event of a Level 2/3 incident, Vic DTP, as per the Maritime Emergencies (NSR) Plan, may provide the following assistance as required:

- Provision of vessels and support to CFA/FRV for chemical spills in State Waters
- · Coordinate the supply of State equipment and personnel resources in support of the Incident Management Team
- Coordinate provision of Victorian equipment and personnel for any interstate or Commonwealth response.

VIC REC updated with Beach's program changes as part of its consultation program and shall be provided a copy of the accepted OPEP.

B. 6. 3 Tasmanian Environment Protection Authority (EPA)

In the event of a spill from a vessel near shore, the equipment within the respective port will be utilised as per the TasPlan through Tas EPA. This equipment may also be available to support a Level 2 or 3 spill where Beach is the Control Agency. Stockpiles of Level 1 equipment are located at Burnie, Devonport, Bell Bay and Hobart Ports and a current list of equipment is available from Tas EPA.

B. 6. 4 AMOSC Resources

AMOSC is supported by a core group of key personnel from oil industry members companies who are trained and regularly exercised in spill response. When called upon under arrangements established in AMOSPlan, Core Group Members can respond to an incident at short notice and provide a high level of expertise in leading teams on the ground responding to an incident. Actual timings and Core Group availability is updated monthly and can be obtained through

AMOSC as required. AMOSC also holds large stockpiles of oil spill response equipment designed for both coastal and offshore use and has established contractual arrangements and processes for the mobilisation of equipment and personnel to assist with a spill anywhere in Australian waters. A list of the AMOSC available equipment can be obtained through the AMOSC or their website.

AMOSC assistance may be sought in the event of a Level 2 or 3 spill. Beach's EMT Leader shall determine when and whether AMOSC notification and assistance will be required.

Under AMOSPlan, should the spill response require equipment or personnel from another company, the request for assistance is made directly by Beach to that company. AMOSC can assist in this dialogue through the Mutual Aid Policy, and Beach will contact AMOSC to activate the relevant Principal & Agency Agreement (of the lending company) and Mutual Aid Policy if borrowing resources.

AMOSC headquarters and their major equipment base are located in Geelong, adjacent to the Port of Geelong Corio Quay Supply base.

Beach shall provide AMOSC a copy of the accepted OPEP.

B. 7. Environmental Monitoring Resources

Beach has a current Master Service Agreement in place with several recognised specialist environmental consultants capable of undertaking scientific monitoring. Beach will undertake audits / desk top reviews of the capabilities of these consultants to ensure that they are capable of meeting the requirements of this OPEP.

Annual reviews of contracts and service providers are completed by Beach to confirm they still meet the required standards and are able to provide the contracted services. If any existing contractors are deemed unsuitable, a like service provider will be appointed. Should it be required (as determined by EMT Leader and the EMT Environment), the environmental consultant will undertake scientific sampling and analysis to fulfil the requirements of this monitoring program as detailed in Operational & Scientific Monitoring Plan (OSMP).

Appendix C Templates and Forms

- C.1. Marine Pollution Report (POLREP)
- C.2. Marine Pollution Situation Report (SITREP)
- C.3. Oil Spill Incident Report Level 1 Spill
- C.4. Oil Spill Incident Report Level 2/3 Spill
- C.5. Stand down of EMT checklist

C. 1. Marine Pollution Report (POLREP)

Online forms from AMSA include:

• Marine Pollution Report (POLREP)

PDF or word version via https://www.amsa.gov.au/forms/harmful-substances-report-polrep-oil

C. 2. Marine Pollution Situation Report (SITREP)

Online form from DTP include:

• Marine Pollution Situation Report (SITREP)

C. 3. Oil Spill Incident Report – Lev	el 1 Spill	
Date:		
Spill observer:		
Report time:		
Reported time:		
Location of the spill:		
Material spilled:		
Estimate of spill quantity and description of the slick:		
Particulars of damage caused as a result:		
Apparent source/cause of the spill:		
Has spill been contained (Tick√)	☐ Yes☐ No	
Comments:		
Location:	Reported by:	Reported to:
Time:	Date:	Phone No:
Are additional resources required	to disperse/contain spill: ☐ Yes☐ No	

C. 4. Oil Spill Incident Report - Level 2/3 Spill

Date:	Report time:					
Spill observer:	Reported to:					
Time spill occurred:	Date spill occurred:					
Material spilled:	API gravity:					
Apparent source/cause:						
Location of spill:	Latitude:		Long	itude:		
Is spill continuing:	Yes		No			
If yes, estimated rate of release:	Cubic meters/day:		bbl/d	lay:		
Volume of discharge: a) estimated	Cubic metres:		bbls:			
Volume of discharge: b) known	Cubic metres:		bbls:			
Size of spill: (plot on chart)						
Rate and direction of slick movement:						
Oil slick type:	Continuous:		Wind	lows:		
Estimated average thickness:						
Estimated time to nearest threatened resource	es: (hrs)					
Meteorological and Ocean Data						
Temperature:						
Wind speed:						
Precipitation:						
Forecast:						
Oceanographic Data:	Tide state:		Direc	tion		
	Currents:		Spee	d:		
Direction: Sea State:	1	2	3	4	5	6+
Average wave height:	Metres:					
Period:	Seconds:					

Date:	Report time:
Comments:	

C. 5. Stand down of EMT Checklist

STAND DOWN CHECKLIST / ACTIONS

KEY ACTIONS:

The EMT Leader is responsible for assigning personnel to commence the collation of emergency data prior to the commencement of the investigation process.

On-going resources for incident control and post incident recovery (if required) should also be considered by the EMT Leader, including current/potential business continuity aspects (per Beach Energy's Business Continuity Plan).

Final information release and/or notification should occur to some, or all, of the following: All Site ERT and support personnel All relevant EMT and support personnel Contractor Management Regulatory authorities **Emergency Services** Employees (off and on duty) Third Parties Employees families/NOK Suppliers and/or contractors Joint Venture Partners and customers Media Government support agencies Mutual aid Environmental agencies Trade unions Local community and pressure groups

Initial 'hot' debrief of all personnel to include:

- A short report by all persons of the history of the incident and their responses;
- · Outstanding problems with health, safety and environment;
- Recovery of production;
- Technical information regarding Beach's ongoing operations; and
- Emotional responses to what has happened.

Then:

- Close additional security arrangements
- Finalise additional catering and other services
- Continue counselling for those involved in the incident
- Compile and file all documents relating to the response
- Ensure that all log entries are signed and that all call records and Sit Rep's are signed off by the person who prepared the document
- Arrange for full incident investigation and analysis
- · Approve/comment on incident debriefing reports and recommended actions

Carry out an After-Action Review to ascertain effectiveness of:

Incident callout	Sit	e ERT functions	
Overall emergency response		Interface with other EMT members	
Recommend revision of Emergency Plans as	required.		
Schedule time for After-Action Review and if	required, full de	brief on the incident.	

Appendix D Bonn Agreement Oil Appearance Code

Code	Description / Appearance	Layer Thickness Interval (Microns)	Litres per km²	Typical Appearance
1	Sheen (silver / grey)	0.04-0.30	40-300	
2	Rainbow	0.30-5.0	300-5,000	
3	Metallic	5.0-50	5,000- 50,000	The same of the sa
4	Discontinuous True Oil Colour	50-200	50,000- 200,000	Mark the second
5	Continuous True Oil Colour	>200	>200,000	

Appendix E Aerial Surveillance Observer Log – Oil Spill

Survey	Details															
Date			Start time		End time	е	(Observers	3							
Incident	t		•	<u>.</u>			1	Area of su	irvey							
Aircraft	Туре		Ca	all sign			1	Average a	altitude		Remote sensing used					
Weathe	er Conditions															
Wind sp	peed (knots)						1	Wind dire	ction							
Cloud b	Cloud base (feet)						,	Visibility (l	Nm)							
Time hi	Time high water						(Current di	rection							
Time lo	Time low water						(Current sp	peed (Nm)							
Slick D	etails															
Slick grid parameters by lat/long								Slick grid	parameters by air s		5	Slick grid dime	ensions			
Length Axis			Width Axis			1	Length Axis Width A			xxis Length			Nm			
Start La	ntitude			Start Latitude				Time (seconds)		Time (seconds)		١	Width		Nm	
Start Lo	ongitude			Start Longitude	tart Longitude							Length			km	
End Lat	titude			End Latitude	End Latitude			Air Speed (Knots)		Air Speed (Knots)		Width			km	
End Lor	ngitude			End Longitude								٦	Γotal Grid Are	ea	km ²	
Code	Colour			%age cover obser	ved		Total Grid Are	a	Area per oil code		Factor			Oil volur	ne	
1	Silver				%			km ²		km ²	40 – 300L/k	km²			L	
2	Rainbow				%			km ²		km ²	300 – 5,000	OL/km ²			L	
3	Metallic				%			km ²		km ²	5,000 - 50,	,000L/k	m ²		L	
4	Discontinuo	us true oil colo	our		%			km ²		km ²	50,000 – 20	00,000	L/km²		L	
5	Continuous	true oil colour			%			km ²		km ²	>200,000L/	/km²			L	
Non sha	aded areas to	be completed	on flight. Sha	aded areas comple	ted on ret	turn.					TOTAL				L	

Appendix F Aerial Surveillance Observer Log – Marine Mammals

Date:	Survey #						
Aircraft/Pilot:	Observer:						
Blue Whale Study Contact:	Enquest Contact:						
Survey Start Time:	Survey Finish Time:						

Event#	Waypoint #	Event time [hh:mm]	Event Position [dd.mmm]	Description of sighting and marine mammal	No. of Marine Mammal(s)	Sterling Position [dd.mmm]
			.°S			.°S
			.°E			.°E
			.°S			.°S
			.°E			.°E
			.°S			.°S
			.°E			.°E
			.°S			.°S
			.°E			.°E
			.°S			.°S
			.°E			. °E

Appendix G Shoreline Assessment

Genera	eral Information																	
Date					Dd/mm/yy	:	5	Survey	Time			Fro	m:					
												То	:					
Weathe	er				Sun / Clou	d / Fog / I	Rain / Wir	ndy										
Locatio	n				Descriptio	n:				La	at:							
									Long:									
Total L	engt	h				m												
Survey	Survey Team																	
Name								Org	anisat	ion								
Shorel	ine '	Туре																
Legend	d: P	= Pri	mary	/ S =	Secondar	у												
	E	(pose	ed B	edro	ck Cliff and	d Seawall:	S			Inte	rtidal	Mud/	Sand	Flats				
	E	(pose	ed B	edro	ck Platforn	n or Reef				Mar	ngrove	es						
	Sł	nelte	ed E	Bedro	ock Platfor	m or Reet	f		Salt marshes									
	E	(pose	ed B	oulde	er/ Cobble	and Rip r	ар		Seagrass (Shallow/Intertidal)									
	Sł	nelte	ed E	Bould	ler/ Cobble	e and Rip	rap			Shallow/Intertidal Corals								
	Pe	ebble	Bea	che	S					Natural Inlets/ Channels								
	Sa	and E	Beac	hes						Marinas/ Artificial Waterways								
Operat	iona	al Fe	atur	es														
Debris	Pres	sent:	Yes	/No	Amount: _	m3	3											
Direct E	Back	shor	e Ac	cess	: Yes / No			Acc	ess Re	estrict	ions:							
Backsh	ore	cliff:	Yes	/ No	Height	r	n	Suit	able L	ay do	wn Ar	ea: Ye	es / No)				
Surfac	e Oi	ling	Con	ditio	ns			<u>'</u>										
Place a	an X	in th	е ар	prop	riate box													
Zone #	Tic	dal Zo	one		Oil Cove	r		Oil T	hickne	ess			Oil C	Charac	ter			
	L	М	U	S	Length	Width	Cover (%)	РО	CV	СТ	ST	FL	FR	MS	ТВ	TP	SR	AP
L		l	Щ_	<u>. </u>	l	L	L	L			<u> </u>	ь	L	L			L	<u> </u>

Legend:

Tidal Zone

L = Lower Tidal M = Middle Tidal U = Upper Tidal S = Super Tidal

Surface Oiling Thickness

PO = Pooled Oil (fresh oil or mousse > 1 cm thick)

CV = Cover (oil or mousse from >0.1 cm to <1 cm on any surface)

CT = Coat (visible oil <0.1 cm, which can be scraped off with fingernail)

ST = Stain (visible oil, which cannot be scraped off with fingernail)

FL = Film (transparent or iridescent sheen or oily film)

Surface Oiling Character

FR = Fresh Oil (unweathered, liquid oil)

MS = Mousse (emulsified oil occurring over broad areas)

TB = Tar balls (discrete accumulations of oil <10 cm in diameter)

TP = Tar Patties (highly weathered oil, of tarry, nearly solid consistency)

SR = Surface Oil Residue (non-cohesive, oiled surface sediments)

AP = Asphalt Pavements (cohesive, heavily oiled surface sediments)

Distribution Guide (% Oil Cover)

10% 20% 30% 40% 60% 70% 80% 90%

10% 20% 30% 40% 60% 70% 80% 90%

10% 20% 30% 40% 60% 70% 80% 90%

10% 20% 30% 40% 60% 70% 80% 90%

10% 20% 30% 40% 60% 70% 80% 90%

10% 20% 30% 40% 60% 70% 80% 90%

10% 20% 30% 40% 60% 70% 80% 90%

10% 20% 30% 40% 60% 70% 80% 90%

10% 20% 30% 40% 60% 70% 80% 90%

10% 20% 30% 40% 60% 70% 80% 90%

10% 20% 30% 40% 60% 70% 80% 90%

10% 20% 30% 40% 60% 70% 80% 90%

10% 20% 30% 40% 60% 70% 80% 90%

10% 20% 30% 40% 60% 70% 80% 90%

10% 20% 20% 20% 20% 20% 20% 20%

10% 20% 20% 20% 20% 20% 20%

10% 20% 20% 20% 20% 20%

10% 20% 20% 20% 20%

10% 20% 20% 20%

10% 20% 20% 20%

10% 20% 20% 20%

10% 20% 20%

10% 20% 20%

10% 20% 20%

10% 20% 20%

10% 20% 20%

10% 20% 20%

10% 20% 20%

10% 20% 20%

10% 20% 20%

10% 20% 20%

10% 20% 20%

10% 20% 20%

10% 20% 20%

10% 20% 20%

10% 20% 20%

10% 20% 20%

10% 20% 20%

10% 20% 20%

10% 20% 20%

10% 20% 20%

10% 20% 20%

10% 20% 20%

10% 20% 20%

10% 20% 20%

10% 20% 20%

10% 20% 20%

10% 20% 20%

10% 20% 20%

10% 20% 20%

10% 20% 20%

10% 20% 20%

10% 20% 20%

10% 20% 20%

10% 20% 20%

10% 20% 20%

10% 20% 20%

10% 20% 20%

10% 20% 20%

10% 20% 20%

10% 20% 20%

10% 20% 20%

10% 20%

10% 20% 20%

10% 20%

10% 20%

10% 20%

10% 20%

10% 20%

10% 20%

10% 20%

10% 20%

10% 20%

10% 20%

10% 20%

10% 20%

10% 20%

10% 20%

10% 20%

10% 20%

10% 20%

10% 20%

10% 20%

10% 20%

10% 20%

10% 20%

10% 20%

10% 20%

10% 20%

10% 20%

10% 20%

10% 20%

10% 20%

10% 20%

10% 20%

10% 20%

10% 20%

10% 20%

10% 20%

10% 20%

10% 20%

10% 20%

10% 20%

10% 20%

10% 20%

10% 20%

10% 20%

10% 20%

10% 20%

10% 20%

10% 20%

10% 20%

10% 20%

10% 20%

10% 20%

10% 20%

10% 20%

10% 20%

10% 20%

10% 20%

10% 20%

10% 20%

10% 20%

10% 20%

10% 20%

10% 20%

10% 20%

10% 20%

10% 20%

10% 20%

10% 20%

10% 20%

10% 20%

10% 20%

10% 20%

10% 20%

10% 20%

10% 20%

10% 20%

10% 20%

10% 20%

10% 20%

10% 20%

10% 20%

10% 20%

10% 20%

10% 20%

10% 20%

10% 20%

10% 20%

10% 20%

10% 20%

10% 20%

10% 20%

10% 20%

10% 20%

10% 20%

10% 20%

10% 20%

10% 20%

10% 20

Sketch Date:

Checklist: (Place an X once completed)					
Oiled Area		Local Features			
Orientation (North)		Access			
Scale		Survey Area (Width/Length)			

Appendix H Internal and External Supporting Documents and Plans

Standard/CDN	Supporting Documents
Internal	
CDN 8189619	After Action Review Procedure
CDN S4810RD718250	Artisan-1 Source Control Contingency Plan (SCCP)
CDN 18386856	Business Continuity Plan
CDN 18985422	CEM Training and Exercising Plan
CDN 18331497	Crisis Communications Plan
CDN 18024233	Crisis Management Plan
CDN 18985346	Emergency and Security Management Standard
CDN 18025990	Emergency Management Plan (EMP)
CDN S4210AD718257	Geographe-4 Source Control Contingency Plan (SCCP)
CDN S4110AD718256	Geographe-5 Source Control Contingency Plan (SCCP)
CDN 4152175	Offshore Spill Response Plan (Kupe)
CDN 3972816	Oil Pollution Emergency Plan (BassGas)
CDN S4100AH717907	Oil Pollution Emergency Plan (Otway)
T-5100-35-MP-005	Otway and Bass RWP
CDN 18387076	Physical Security Manual
Element 8	Risk Management and Hazard Control
CDN S4110AD718259	Thylacine North-2 Source Control Contingency Plan (SCCP)
Matrix (via Boardwalk)	Training and Capability Matrix
CDN 8189619	After Action Review Procedure
CDN S4810RD718250	Artisan-1 Source Control Contingency Plan (SCCP)
CDN 18386856	Business Continuity Plan
CDN 18985422	CEM Training and Exercising Plan
CDN 18331497	Crisis Communications Plan
CDN 18024233	Crisis Management Plan
CDN 18985346	Emergency and Security Management Standard
CDN 18025990	Emergency Management Plan (EMP)
CDN S4210AD718257	Geographe-4 Source Control Contingency Plan (SCCP)
CDN S4110AD718256	Geographe-5 Source Control Contingency Plan (SCCP)

Standard/CDN	Supporting Documents			
CDN 18630468	Health Emergency Plan			
CDN 18330844	Human Resources Emergency Plan			
CDN 16744575	Incident Management Directive			
CDN 4152175	Offshore Spill Response Plan (Kupe)			
CDN 3972816	Oil Pollution Emergency Plan (BassGas)			
CDN S4100AH717907	Oil Pollution Emergency Plan (Otway)			
External				
AMSA	Wildlife Response Plan for Marine Pollution Emergencies			
AMSA	Identification of Oil on Water. Aerial Observation and Identification Guide			
	https://www.amsa.gov.au/sites/default/files/2014-01-mp-amsa22-identification-oil-on-water.pdf			
AMSA	NP-GUI-025: National Plan response, assessment and termination of cleaning for oil contaminated foreshores (AMSA 2015)			
	https://www.amsa.gov.au/marine-environment/national-plan-maritime-environmental-emergencies/np-gui-025-national-plan			
AMSA	National Response Team Policy (NP-POL-002) 20 Feb 2023			
	https://www.amsa.gov.au/sites/default/files/national-response-team-policy-february-2023_0.pdf			
AMSA	National Plan for Maritime Environmental Emergencies ('NatPlan') (AMSA 2020)			
	https://www.amsa.gov.au/sites/default/files/national-plan-maritime-envrironmental-emergencies-2020.pdf			
AMOSC	AMOSPlan (AMOSC 2021)			
	https://amosc.com.au/wp-content/uploads/2021/10/amosplan-2021.pdf			
APPEA	Operational and Scientific Monitoring Bridging Implementation Plan Template – Revision A (APPEA 2021)			
	https://www.appea.com.au/wp-content/uploads/2021/08/Joint-Industry-OSM- Bridging-Implementation-Plan-12032021.pdf			
APPEA	Australian Offshore Titleholders Source Control Guidelines - APPEA Memorandum of Understanding (Section 7), Revision 0, (APPEA 2021)			
	https://www.appea.com.au/wp-content/uploads/2021/09/210921-Australian- Offshore-Titleholders-Source-Control-Guideline-Rev-0-APPROVED-Web.pdf			
Australian Marine Parks	South-east Commonwealth Marine Reserves Network Management Plan 2013-23 (Director of National Parks 2013)			
	https://parksaustralia.gov.au/marine/pub/plans/se-network-management-plan2013-23.pdf			

Standard/CDN	Supporting Documents			
DEECA	Victorian Emergency Animal Welfare Plan Revision 2 (DELWP 2019)			
	https://agriculture.vic.gov.au/ data/assets/pdf file/0005/567077/Victorian-Animal-			
	Emergency-Welfare-Plan.pdf			
Department of Climate Change, Energy, the Environment and Water (DCCEEW) - Commonwealth	EPBC Regulations 2000 – Part 8 Division 8.1 interacting with cetaceans			
DCCEEW	For Conservation Advice and Recovery Plans see activity EP or:			
	Recovery Plans:			
	https://www.dcceew.gov.au/environment/biodiversity/threatened/recovery-			
	<u>plans/made-or-adopted</u>			
	Conservation advice:			
	https://www.dcceew.gov.au/environment/biodiversity/threatened/conservation-advices			
	Species Profile and threats Database:			
	http://www.environment.gov.au/cgi-bin/sprat/public/sprat.pl			
EPA Tasmania	Tasmanian Oiled Wildlife Response Plan (WildPlan) (DPIW 2006)			
	https://epa.tas.gov.au/Documents/WildPlan final.pdf			
EPA Tasmania	Tasmanian Marine Oil and Chemical Spill Contingency Plan ('TasPlan') (DPIPWE 2022)			
	https://epa.tas.gov.au/Documents/TasPlan.pdf			
Emergency Management	State Emergency Management Plan (SEMP) (EMV 2021)			
Victoria (EMV)	https://www.emv.vic.gov.au/responsibilities/semp			
EMV	SEMP Maritime Emergencies (non-Search and Rescue) SubPlan ('VicPlan') Edition 2 (EMV 2021)			
	https://www.emv.vic.gov.au/responsibilities/state-emergency-management-plan- sub-plans/semp-maritime-emergencies-non-search-and-rescue-sub-plan			
NOPSEMA	Guidance Note N-04750-GN1488 A382148 – Oil Pollution Risk Management (NOPSEMA 2021)			
	https://www.nopsema.gov.au/sites/default/files/documents/2021-07/A382148.pdf			
NOPSEMA	NOPSEMA Environment Bulletin - Oil spill modelling (NOPSEMA 2019)			
	https://www.nopsema.gov.au/sites/default/files/documents/2021-04/A652993.pdf			
NOPSEMA	NOPSEMA Environment Alert - Oil spill sampling and source identification (NOPSEMA 2017)			

Standard/CDN	Supporting Documents
RPS APASA Report	Thylacine Installation and Commissioning – Phase 5 Oil Spill Modelling Report (Rev 1). No: MAQ1160J. (19 August 2022)
RPS APASA Report	Thylacine Installation and Commissioning – Phase 5 Oil Spill Modelling – Variation 1. No: MAQ1217J. (02 November 2022)
RPS APASA Report	Beach Energy – Yolla Platform Oil Spill Modelling Reprocessing Report (Rev 0). No: MAQ0925J. (25 February 2020).
RPS APASA Report	Beach Energy Artisan-1 Exploration Well Oil Spill Modelling. No: MAQ0795J. (2019).
RPS APASA Report	Otway Offshore Operations -Oil Spill Modelling (Rev 1). No: MAQ1246J (16 March 2023)

Appendix I Testing Protocols Linked to Regulatory Commitments and Objectives

Protocol Testing including field deployment Beach to conduct a test. Announcing "this is a test / exercise call only".	Annual Scheduled Tests	Scheduled Mar Qtr.	Scheduled Jun Qtr.	Scheduled Sept Qtr.	Scheduled Dec Qtr.
Vessel Spill / Collision (4.2.1)	1		1		
Loss of integrity – Platform or Pipeline (L2/L3) (4.2.2)	1			1	
Loss of Well Control (L2 / L3) (4.2.3)	1				1
For the avoidance of doubt, all above proto above protocols can be tested in an exercise		-			
Desktop testing schedule (note, Beach may	test individua	illy or in an ex	ercise)		
Effectiveness of OPEP & OSMP in guiding spill response and remediation based upon: • notification timing and completeness • timeliness of response according to predicted response timing • availability of response personnel • training and competency of response personnel	2	1		1	
Test the effectiveness of Emergency Management Plan in guiding EMT to fulfil roles and responsibilities	2		1		1
Validate contractual arrangements with external service providers the capability of each service provider to respond according to scope of OPEP.	2	1		1	
Validate equipment stock levels and deployment times from AMOSC (desktop) based upon those presented within the OPEP	2		1	1	
Internal and external training requirements for EMT validated (desktop)	2	1			1
Test the effectiveness of Emergency Management Plan in guiding EMT to fulfil roles and responsibilities	2		1		1
Validate the capability of environmental monitoring providers to ensure they	2	1		1	

Protocol Testing including field deployment Beach to conduct a test. Announcing "this is a test / exercise call only".	Annual Scheduled Tests	Scheduled Mar Qtr.	Scheduled Jun Qtr.	Scheduled Sept Qtr.	Scheduled Dec Qtr.
continue to meet Beach requirements based upon company spill risk profile and potential monitoring scope of work (desktop)					
Validate external and external training requirements for EMT validated (desktop)	2		1		1
Test Emergency communications shall be tested between ERT and EMT	2	1		1	
Validate Emergency notifications between EMT and Regulator(s) tested (including regulatory timeframes)	2	1	1		
Emergency communications between the MODU and EMT / SCIMT tested	2			1	1
Emergency notifications between EMT and Regulator(s) tested (including regulatory timeframes)	2	1		1	
Communication systems and methods between CMT / EMT Leader / SCIMT Leader / EMT members tested	2		1		1
OSTM arrangements tested	2			1	1
Beach shall test the effectiveness of Source Control Contingency Plan guiding SCIMT to fulfil roles and responsibilities	2		1		1
Beach shall test logistics pathways for mobilisation & deployment of L2 / L3 equipment, including support vessels and suitable MODUs validated (desktop)	2		1	1	
Validation Well Control Specialists capability continues to meet Beach requirements based upon company spill risk profile (desktop)	2			1	1
Internal and external training requirements for the SCIMT validated (desktop)	2	1		1	
Test readiness or arrangements to implement the relief well plan under the APPEA MoU	2		1		1

Protocol Testing including field deployment Beach to conduct a test. Announcing "this is a test / exercise call only".	Annual Scheduled Tests	Scheduled Mar Qtr.	Scheduled Jun Qtr.	Scheduled Sept Qtr.	Scheduled Dec Qtr.
Totals	45	9	11	12	13

This table aligns with the schedule presented in the CEM Training and Exercising Plan.

End of document